Jacksonville Tree Commission

Thursday, January 23, 2020 – 9:30 AM

117 West Duval Street, Third Floor, Conference Room C

Commissioners: Chris Flagg, Chair Advisors: Susan Grandin

Curtis Hart, Vice Chair Richard Leon

Aaron Glick Kathleen McGovern

John Pappas Joel Provenza

Mike Robinson

Rhodes Robinson Staff: Cindy Chism

Ron Salem

AGENDA (Revised)

Order of Agenda is Subject to Change

- 1. Call to Order Chair
- 2. Roll Call and Verification of Quorum Chair
- 3. Submittal of Speaker's Cards Chair
- 4. Reports:
 - a) Fund balance and encumbrance report for 15(F), 15(N) and BJP Joel Provenza
 - **b)** Status of Pending Tree Projects Kathleen McGovern
 - c) Fund Status of 630-CITY, Remove & Replace and Level 2 Programs- Richard Leon
- 5. Action Items:
 - a) Approval of Minutes from December 18, 2019 meeting Chair
 - **b)** Proposed Level 2 Project(s)
 - i. Cathedra District Tree Planting
 - 1. Presentation Kathleen McGovern/Richard Leon
 - 2. Public comment
 - 3. Vote
 - ii. Yates Building Tree Planting
 - 1. Presentation Kathleen McGovern/Richard Leon
 - 2. Public comment
 - 3. Vote

c) Discussion and vote regarding Ordinances 2019-880 and 2019-886 – Susan Grandin/Kathleen McGovern

6. Old Business

a) Schedule Landscape Code Revision Meeting

7. New Business

- a) Expand Approved Tree List Kathleen McGovern
- **b)** Discussion on letter to Licensed Professionals from Speaker of the House Jose Oliva Susan Grandin
- 8. Public Comment General
- 9. Adjournment the next meeting is February 19th.

Jacksonville Tree Commission Meeting Minutes January 23, 2020 Approved February 19, 2020

Commissioners Present:

Chris Flagg, Chair

Curtis Hart, Vice Chair

Mike Robinson John Pappas Ron Salem

Staff: Cindy Chism

Public: Fred Pope, Public Works

> John November, Public Trust Dave McDaniel, Public Works Mike Zafaroni, Liberty Landscape Courtney Wilson, Greenscape

Anna Dooley, Greenscape

Advisors: Susan Grandin, OGC

Kathleen McGovern, City Arborist

Richard Leon, Urban Forest Manager

Joel Provenza, Accounting

Steven Tocknell, Cathedral District Vrinda Jerome, Public Works Intern

Todd Little, Public Works

1. Call to Order - Chair

2. Roll Call and Verification of Quorum - Chair

3. Submittal of Speaker's Cards - Chair

4. Reports:

- a) Fund balance and encumbrance report for 15(F), 15(N) and BJP (Attachment A) Joel Provenza
- b) Status of Pending Tree Projects (Attachment B) Kathleen McGovern
- c) Fund Status of 630-CITY, Remove & Replace and Level 2 Programs (Attachment C) Richard Leon

5. Action Items:

- a) Approval of Minutes from December 18, 2019 meeting Chair
 - i. Ms. Grandin pointed out corrections to Old Business c) and d).
 - ii. Mr. Provenza discussed with the Comptroller moving the project funds into a separate account. Legislation would be required and all accounts impacted thus far would need to be identified then a new account could be set up and everything could be moved. So it is possible. Ms. Grandin will follow-up.
 - iii. Mr. Hart made a motion to approve the minutes with the changes noted, seconded by Mr. M. Robinson, none opposed, approved.
- **b)** Proposed Level 2 Project(s)
 - i. Cathedra District Tree Planting (Attachment D)
 - 1. Presentation Kathleen McGovern
 - 2. Public comment Mr. Tocknell expressed his appreciation for the project. This project will get the ball rolling to beautify this area. Mr. M. Robinson asked about the Topal Holly. Ms. McGovern replied it's an Eaglston Holly, Plan-It GEO labels it a Topal Holly.

- 3. Vote Motion made by CM Salem to approve this project as presented, seconded by Mr. M. Robinson, none opposed. Project approved.
- ii. Yates Building Tree Planting (Attachment E)
 - 1. Presentation Kathleen McGovern
 - 2. Public comment Mr. Flagg asked about planting Southern Magnolias in such a heavy pedestrian area. Ms. McGovern responded because there are existing bump-outs already present, most of the debris from these trees will fall back into there. We are also using a cultivar Magnolia so it will be narrower and not as big. Mr. M. Robinson asked about soil replacement. Ms. McGovern said that some will be excavated and replaced just to be on the safe side. Mr. M. Robinson continued after the 2 year warranty is there watering? Ms. McGovern answered after 2 years the trees should be established well enough to do well.
 - 3. Vote Motion made by Mr. Hart to approve this project as presented, seconded by Mr. M. Robinson, none opposed. Project approved.
- c) Discussion and vote regarding Ordinances 2019-880 and 2019-886 CM Salem
 - i. As there have been several appropriations through the City Council for different tree planting programs and funds, some members of the Council pointed out it as it requires significant funds to put an ordinance through we should be more cognizant of doing this less frequently. CM Salem suggested leaving these appropriations alone but in the future, put through an appropriation for a minimum of a year and calculate what that would be and include that in the legislation. In the future Ms. McGovern will provide Ms. Grandin information about how long the monies will last so Ms. Grandin may include it in the legislation's whereas clauses.
 - ii. Mr. McDaniel suggested some type of fact sheet on the different tree mitigation funds be created to assist with any questions which may arise. **Mr. McDaniel will generate this fact sheet**.
 - iii. Mr. Hart asked how much mitigation funds are being collected yearly and for the last 5 years. Mr. Leon also asked about the interest generated. Mr. Flagg also asked about a graphic, by Council district of where we have planted by year, before and after. Mr. Leon said we could show you on an overlay all the trees we've planted. We will bring it next meeting. CM Salem suggested CM White, Neighborhoods, might also like to see this presentation as well.
 - iv. Mr. McDaniel pointed out that no further advertising has been done since the first one. We need to take this into consideration the next appropriation. In addition as the Level 3 Project requests increase, is it possible to treat Level 3 Plantings as we do 630-CITY and Level 2s, i.e., have a single pot of money instead of going to Council for each project. The Level 3 would still go through the Tree Commission and then MBRC. This would cut down on going before the Council and significantly improve the speed in which a Level 3 Project could begin planting.
 - v. Mr. Hart pointed out the 630-CITY program fund requests should be calculated by how many trees the crews can plant per year, not how many trees are requested. Mr. Leon responded the 2 areas of possible bottleneck are contacting the customer, confirming with them, then finding a species the other is on the contractor's end. This is a learning process, as we get better, the planting rate increases.

6. Old Business

- a) Schedule Landscape Code Revision Meeting Cindy Chism
 - i. Mr. Pope pointed out at the last Landscape Revision meeting, a subcommittee was formed consisting of himself, Ms. Grandin, Jeff Lucovsky, Dave McDaniel and Steven Davis. Mr. Hart volunteered to be the Commissioner involved. **Ms. Chism will contact the listed personnel and schedule the meeting**.

7. New Business

- a) Expand Approved Tree List (Attachment F) Richard Leon
 - i. A random sample of our street tree inventory revealed 25% were Crepe Myrtles. As a result we would like to expand the Tree List; on your attachment are the trees we would like to add. We would like to diversify the palate for small trees for utility constraints and help to eliminate the possibility of losing 25% of our street tree canopy to some type of blight.
 - ii. CM Salem pointed out Mayor Delaney's intention was Jacksonville would be known for her Crepe Myrtles. Is there any advantage to having that reputation and that particular tree? Mr. Flagg added the hardiness of the tree is a big factor.
 - iii. Mr. Pappas asked about maintenance issues with the proposed trees. Mr. McDaniel said Crepe Myrtles are very high maintenance. Mr. Leon added the proposed trees do not have any increased maintenance issues.
 - iv. Mr. M. Robinson suggested adding Loblolly Pine, Sand Pine, and Shortleaf Pine as well.
 - v. Mr. M. Robinson made a motion to add to the Approved Tree List the proposed species presented in Attachment F plus Sand Pine and Echinata Pine also called Shortleaf Pine; seconded by CM Salem. None opposed, motion approved.
- b) Discussion on letter to Licensed Professionals from Speaker of the House Jose Oliva (Attachment G) –
 Susan Grandin
 - i. To paraphrase the letter from the Florida House Speaker, the statute basically says "don't let anyone tell you, you must have permission to remove a tree on residential property."
 - ii. Florida Statute 163.045 reads: 1) A local government may not require a notice, application approval permit fee or mitigation for the pruning, trimming, or removal of a tree on residential property if the property owner obtains documentation from an Arborist certified by the International Society of Arboriculture or a Florida licensed Landscape Architect that the tree presents a danger to persons or property. 2) Local government may not require a property owner to replant a tree that was pruned, trimmed or removed in accordance with this section. 3) This section does not apply to specifically delegated authority for mangrove protection.

- iii. The Ms. Grandin continued, the language of the Statute allows a little flexibility for the interpretation by the City; 1) Residential property is not defined; and 2) Who can be the certified Arborist or Landscape Architect. The Planning Director suggested we keep the definition of residential already in our Landscape Code, which is "a single family lot, not capable of further division." The City to be given the option to use our own Arborist or Landscape Architect to determine if the tree is a danger to persons or property. This would alleviate the property owner hiring a company to remove the tree and that company's Arborist certifying the tree as dangerous which is a conflict of interest.
- iv. Mr. Hart was on the committee which generated this addition to the Statutes. It is based on several government agencies in South Florida which had become overly restrictive about trimming, pruning or removing trees on personal lots. Ms. Grandin clarified so the word residential means personal lots, individual homes and their lots. The City of Jacksonville Planning Director defines residential terms of the building code as single family residential. Currently there is an exemption for any tree, whether it's a danger or not, if the property is already occupied. City of Jacksonville is somewhat ahead of the curve; however, the Planning Director did not want any interpretation to be expanded to the Land Use Category. Mr. Hart responded, it was not intended to do that, but that doesn't mean it won't be interpreted differently. Currently our Code says a homeowner is required to pay a \$75 permit fee to get permission not to mitigate any tree the homeowner would like to remove. The Statute says that is not required. As our Code is being revised, by this Commission, this may be included. Currently we are practicing what the Statute says but the Code does not reflect that. Ms. Grandin will ensure the Landscape Code Revision Subcommittee discusses this issue.

8. Public Comment

- a. Anna Dooley, Greenscape Following the deferral of the Equestrian Center Tree Planting Project, several internal meetings were held as well as comments from City Staff and we believe all of the issues have been resolved. The Equestrian Center has made several changes and new requests so we are back at the drawing board but now we know what the current procedure is and hope to be able to present the revised project very soon.
- b. John November, Public Trust Following up on Mr. McDaniel's suggestion regarding Level 3 funds, currently the Code says "The Director of Finance Administration is authorized and directed to make disbursements from this fund after Council appropriation upon written requisition by the Director of Public Works or the Director of Parks." We need to make sure we are following the Code and if not get it changed. However, after reading, it appears Mr. McDaniel's idea is viable without changing the Code once the Council appropriated the funds. However, the question is still to be assessed by OGC.
- 9. Adjournment the next meeting is February 19th.

BUDGET BALANCE REVIEW

Attachment A

INDEX CODE	Index Code Titles	BUDGET	Actual	Encumbrance	Unencumbered Budget Balance	Reserves	Unencumbered Balance net of Reserves
	Subfund 15F Revenue						
PWOD15FTP IXSF15FPW	TREE PROTECTION & RELATED EXPENSES TREE PROTECTION & RELATED EXPENDITURES	33,904,340 8,722,073	46,904,559 9,549,442		13,000,219		13,000,219 827,369
JXSF1SF	TREE PROTECTION & RELATED EXPENDITURES	*.	8,580		8,580		8,580
TRIN15FFR31R	TRE TO 15F TREE PROTECTION FR 31F CONVERSION AND MONCASH BEVENIIF ENTRIES	392	338.836		338,836		338,836
	Total Subfund 15F Revenue	42,626,806	56,801,810		14,175,003		14,175,003
	* Subfund 15F Expenditures			:			
PW0D15FF5A5	FORREST STREET ASH SITE TREE/PLANTING	587,850	581,856	266'5	156		9 156
PWOD15FNMS PWOD15F8DAS	NORTH MAIN STREET LANDSCAPING BROWN'S DUMP ASH SITE TREE/PLANTING	364,730	359,549	5,181	****	ı	-
DWOONSEECAS	STU B. CI EVELAND ASH SITE TREE/BLANTING	494.715	465.455	28,760	•	1	1
PWOD15FDCS	DUVAL COUNTY SCHOOL BOARD PROPERTY	125,000	32,757		92,244	•	92,244
PWOD15FZLAE PWOD15FIBCI	ZOO LANDSCAPING-ASIAN EXHIBIT INTERSEC, BRIDGE, MISC 09/30 LANDSCAPING	1,824,408	792,976	1,031,432	18,468		18,468
PWOD15FR0W	COUNTY-WIDE TREE PROG-RIGHT OF WAY	086'626'9	4,943,915	454,536	1,581,529	•	1,581,529
PWML15F	TREE MAINTENANCE	2,539,113	2,373,722	119,866	45,525	1	45,525
PW0D15FATPP	AVONDALE TREE PLANTING PLAN	31,233	24,986	6,247	•		,
PWOD15FKSCP	KING ST. PLANTING COLLEGE TO PARK	85,366	092'69	16,106	•	•	,
PW0D15FHAMM	HAMMOND BLVD PROJECT	175,761		•	175,761	1	175,761
PWOD15FVPP	COUNTY-WIDE TREE PROG-PRESERVATION PARKS	1,000,000	485,146	4	514,854		514,854
PWOD15FVAP	COUNTY-WIDE TREE PROG-ACTIVE PARKS	1,151,965	019,420	1.836	(D)	• •	(0)
PWCD15FC5ABP	LEUST. AUG AT BARTINAM PARK	26.436	21,149	5,287	1	•	
PWOD15FPRBB	PATTON RD AND BEACH BLVD TREE PLANTING	32,203	22,775	9,428	0		0
PWML15F630CT	630-CITY TREE PLANTING PROG	1,800,000	1,045,921	681,483	72,596		72,596
PW0D15FMANRD	MANDARIN ROAD TREE PLANTING	103,840	21,173	8,066	74,601		74,601
PWOD15FMRB	MONCRIEF RD BEAUTIFICATION PROJECT	409,341	6 6	409,341	, 100		105 040
PWOD15F5PRTR	SPRINGFIELD PRESERVATION TREE PLANTING	7/8,8/7	366 316	415,439	Thorn The Control of		cheiner
PWODISTRATA	LEVEL 2 TREE PLANTING PROGRAM	1.000.000	62,564	647,272	290,164		290,164
PWOD15FD8TP	DISTRICT 8 TREE PLANTING	263,837		263,837			
PW0D15FTP	TREE PROTECTION & RELATED EXPENSES	3,548,513	2,097,444		1,451,069	1,434,654	16,415
JXSF15FPW	TREE PROTECTION & RELATED EXPENDITURES	2,000,635	•	3	2,000,635	2,000,635	, <
JXSF15F	TREE PROTECTION & RELATED EXPENDITURES	265,741		4	147,602	2 704 050	2 630 807
	Subtund 15F Expenditures Includes accounts with encumbrances and budget balances	lances	14,535,600	4,133,304	1,50,425,4	acatro de	
	Insertimbared Rudes Ralance						
	Revenues						14,175,003
	Expenditures						7,321,837
	Unencumbered Balance net of Reserves		The state of the s				17 875 044
	Subtund 15F Available to Appropriate (budget less Artual less Entumorante less Uneitumbet to budget unique)	(LIZI 1833 EFEUMONING 1632 Suram	CUMPETER DANGE: COMMISS.				

INDEX CODE	Index Code Titles	BUDGET	Actual	Encumbrance	Unencumbered Budget Balance	Reserves	Unencumbered Balance net of Reserves
MINSTOOMA	Subfund 15N Revenue TREE MITIGATION & RELATED EXPENSES	305,139	5,317,547	Ī	5,012,409		
	Total Subfund 15N Revenue	305,139	5,317,547		5,012,409	•	
	Total Subfund 15N Revenue	305,139	5,317,547	•	5,012,409		5,012,409
	*Subfund 15N Expenditures						
PWOD15NHR	HARTS ROAD TREE PLANTING	7,548	4,421	3,127	2	4	
JXSF1SN	TREE MITIGATION & RELATED EXPENSE	1 20 50	301.64	2 2 2 7	1 45 508	1	45 598
PW/OD15FPR88	MANDAKIN KOAD I KEE PLANTING PATTON RD AND BEACH BVLD TREE PLANTING	62,080	62,080	130 fc	Part of the same o	55	*
	Subfund 15N Expenditures	131,834	19,787	6,448	45,599	I de la company	45,598
	* Includes accounts with encumbrances and budget balances Subfund 15N Available to Appropriate (Budget less Actual less Encumbrance less Unencumbered Budget balance)	alances ktual less Encumbrance less Uner	ncumbered Budget balance)				5,012,410
PWCP351MIT	Better Jacksonville Plan TREE MITIGATION PROJECT	1,717,826	,	,	1,717,826		1,717,826
	Better Jacksonville Plan (for Tree Mitigation) Available to Appropriate (Budget less Actual less Encumbrance less Unencumbered Budget balance)	e to Appropriate (Budget less Ac	tual less Encumbrance less Un	ncumbered Budget balance			1,717,826
	Total 15F and 15N Funds						22,688,443
	Better Jacksonville Plan - TREE MITIGATION PROJECT						1,717,826
	Grand Total 01/20/2020						24,606,269
	Grand Total 12/13/19						24,492,916
	Difference		:				113,353

01/20/20	FV 2019	FY 2019	FV 2019	FY 2019	FY2019	FY2019	FY2019	FY2019	FY2019	FY2020	FY2020	FY2020	FY2020
Revenues by month	January	February		April	May	June	ylut	August	September	- 1	November	December	January
TREE MITIGATION FUNDS - ARTICLE 25	54,168	26,146	119,640	47,804	81,548	18,714	28,268	72,832	4,884	50,508	113,712	15,318	12,420
INVESTMENT POOL EARNINGS	39,249	42,747	54,262	56,976	65,426	64,904	51,668	84,924	194,948	£	67,450	55,038	ć
CONTRIBUTIONS FROM PRIVATE SOURCES	215,544	30,044	1,684,300	159,248	402,280	314,029	78,144	312,724	136,914	268,808	4,332	115,230	9,462
(15F) TREE PROTECTION & RELATED EXPENDITURES	308,961	98,936	1,858,202	264,028	549,254	397,647	158,080	470,480	336,746	319,316	224,584	185,586	21,882
TREE MITIGATION FUNDS - ARTICLE 25	198,209	15,905	8,633	14,162	49,494	30,806	15,622	39,931	7/6'6	72,927	27 886	11,388	3,150
INVESTMENT POOL EARNINGS	7,646	8,450	10,914	11,460	12,255	12,082	9,555	15,697	36,659	1	12,768	10,542	۱
(15N) TREE MITIGATION & RELATED EXPENSE	205,855	24,356	19,547	229'52	61,749	42,888	25,177	55,268	46,636	72,927	40,654	21,930	3,150
Total Monthly Revenues	514,816	123,292	1,877,749	289,650	611,003	440,535	183,258	526,107	383,383	392,243	265,238	207,516	25,032
				1									
	FY 2019	FY 2019	FY 2019	FY 2019	FY 2019	FY 2019	FY 2019	FY 2019	FY 2019	FY 2020	FY 2020	FY 2020	FY2020
Expenditures by month	January	February	March	April	May	June	July	August	September	October	November	December	January
(15F) TREE PROTECTION & RELATED EXPENDITURES	170,128	87,592	75,973	37,891	9,510	18,240	514,126	191,136	166,049	327,748	29,278	394,083	281,955
(15N) TREE MITIGATION & RELATED EXPENSE	1,294)	62,080	13,286	9	×	٠	3,127	T				141
Better Jacksonville Plan - TREE MITIGATION PROJECT	ř	Х	ĸ	ř	·	ř			6		10	9	e
Total Monthly Expenditures	171,423	87,592	138,053	51,177	9,510	18,240	514,126	194,263	166,049	327,748	29,278	394,083	281,955

DOC, NO December 1979-94 DECOMBLE COLOGICAL SOCIETY TOTAL STATES PAPOLISTROM PODIO1756001 STERNANDINA AULICIA & STONE, LLC. 1064-62 PAPOLISTROM PODIO1756002 STERNANDINA AULICIA & STONE, LLC. 1064-62 PAPOLISTROM PODIO1756002 STERNANDINA AULICIA & STONE, LLC. 1064-62 PAPOLISTROM PODIO1756004 STONE, LLC. 1064-62 PAPOLISTROM PO	į					320	I make of the latter of the la
CTOW/ORDERS 15 MCCSONVILE ZOOLGGICA SOCIETY 1011432.38 PWOD1597DW	À.	DOC_NO	Doc Surfa	Sub fund	VENDOR NAME	Amount INDEX CODE	INDEX CODE HINE
PORDIOTISMO 11 FERNANDINA MULCIA STONE, LIC. 1006 BROYDSTROW PORDIOTISMO 11 15 FERNANDINA MULCIA STONE, LIC. 180246 PWODISFROW PORDIOTISMO 11 FERNANDINA MULCIA STONE, LIC. 180246 PWODISFROW PORDIOTISMO 11 FERNANDINA MULCIA STONE, LIC. 180246 PWODISFROW PORDIOTISMO 12 FERNANDINA MULCIA STONE, LIC. 180246 PWODISFROW PORDIOTISMO 13 FERNANDINA MULCIA STONE, LIC. 180246 PWODISFROW PORDIOTISMO 15 FERNANDINA PREEEDERFIT COMPANY 1836.24 PWODISFROW PORDIOTISMO 15 FERNANDINA PREEEDERFIT COMPANY 2879.25 PWODISFROW PORDIOTISMO 15 FERNANDINA PREEEDERFIT COMPANY 2879.24 PWODISFROW PORDIOTISMO 15 FERNANDINA PREEEDERFIT COMPANY 2879.24 PWODISFROW PORDIOTISMO 15 FERNANDINA MULCIA STONE, LIC. 1896.24 PWODISFROW PORDIOTISMO 15 FERNANDINA MULCIA STONE, LIC. 2872.24 PWODISFROW PORDIOTISMO 15 FERNANDINA MULCIA STONE, LIC. 2892.24 PWODISFROW PORDIOTISMO 15	2020	CTPW07000014	10	15F	JACKSONVILLE ZOOLOGICAL SOCIETY	1031432.38 PWOD15FZLAE	ZOO LANDSCAPING-ASIAN EXHIBIT
PORDETISEDO 11 FERNANDINA MULCH & STONE, LLC 451575 ARROD STROW PORDETISEDO 10 15 FERNANDINA MULCH & STONE, LLC 38266 PWODISFROW PORDETISEDO 10 15 FERNANDINA MULCH & STONE, LLC 38266 PWODISFROW PORDETISEDO 10 15 FERNANDINA MULCH & STONE, LLC 38266 PWODISFROW PORDETISEDO 10 15 FERNANDINA MULCH & STONE, LLC 38266 PWODISFROW PORDETISEDO 10 15 FERNANDINA MULCH & STONE, LLC 38266 PWODISFROW PORDETISEDO 10 15 FERNANDINA MULCH & STONE, LLC 38268 PWODISFROW PORDETISEDO 15 FERNANDINA PRE EXPERT COMPANY 3826.2 PWODISFROW PORDETISEDO 15 FERNANDINA MULCH & STONE, LLC 3826.8 PWODISFROW PORDETISEDO 15 FERNANDINA MULCH & STONE, LLC 3827.8 PWODISFROW PORDETISEDO 15 FERNANDINA MULCH & STONE, LLC 3827.8 PWODISFROW PORDETISEDO 15 FERNANDINA MULCH & STONE, LLC 3827.8 PWODISFROW PORDETISEDO 15 FERNANDINA MULCH & STONE, LLC 3827.8 PWOD	2020	PO0801758001	01	15F	FERNANDINA MULCH & STONE, LLC.	1096.8 PWOD15FROW	COUNTY-WIDE TREE PROG-RIGHT OF WAY
PORDITISEDO 11 FERRANDINA MUCICA STONE, LIC 389.96 PWODISFROW PORDISTISCO 13 FERRANDINA MUCICA STONE, LIC 389.96 PWODISFROW PORDISTACOO 15 FIRE DANEY TREE EMERT COMPARY 1381.3 PWODISFROM PORDISTACOO 15 FIRE DANEY TREE EMERT COMPARY 589.15 PWODISFROM PORDISTACOO 15 FIRE DANEY TREE EMERT COMPARY 581.3 PWODISFROM PORDISTACOO 15 FIRE DANEY TREE EMERT COMPARY 581.3 PWODISFROM PORDISTACIO 15 FIRE DANEY TREE EMERT COMPARY 581.3 PWODISFROM PORDISTACIO 15 FIRE DANEY TREE EMERT COMPARY 581.6 S.P. PWODISFROM PORDISTACIO 15 FIRE DANEY TREE EMERT COMPARY 581.6 S.P. PWODISFROM PORDISTACIO 15 FIRE DANEY TREE EMERT COMPARY 582.8 PWODISFROW PORDISTACION 15 FIRE DANEY TREE EMERT COMPARY 582.8 PWODISFROW PORDISTACION 15 FIRE DANEY TREE EMERT COMPARY 582.8 PWODISFROW PORDISTACION 15 FIRE DANEY TREE EMERT COMPARY 472.4 PWODISFROW PORDISTACION 15 FI	2020	PO0801758002	10	15F	FERNANDINA MULCH & STONE, LLC.	45157.5 PWOD15FROW	COUNTY-WIDE TREE PROG-RIGHT OF WAY
PORGADISTROON 0.0 15 FERNANDINA MUTCH & STORIE, ILC. 38456 PRODISTROW	2020	PO0801758003	10	15F	FERNANDINA MULCH & STONE, LLC.	180246 PWOD1SFROW	COUNTY-WIDE TREE PROG-RIGHT OF WAY
POSD095/00001 04 15F THE DAVEY TREE EPERFIT COMPANY S1945 PWOD15FROAS	2020	PO0801758004	10	15F	FERNANDINA MULCH & STONE, LLC.	38496 PWOD15FROW	COUNTY-WIDE TREE PROG-RIGHT OF WAY
	2020	PO3019740001	8	15F	THE DAVEY TREE EXPERT COMPANY	11054.61 PWOD1SFROW	COUNTY-WIDE TREE PROG-RIGHT OF WAY
POSTORISTOROM	2020	PO3019740003	03	15F	THE DAVEY TREE EXPERT COMPANY	\$994.5 PWOD15FF5AS	FORREST STREET ASH SITE TREE/PLANTING
POTAD2942000 OL 15F THE DAVEY TREE EPRET COMPANY 1387-94 PWOD15FGASP POTAD2942010 1 15F THE DAVEY TREE EPRET COMPANY 1386-42 PWOD15FGASP POTAD2942013 0 15F THE DAVEY TREE EPRET COMPANY 1386-42 PWOD15FGAPP POTAD2942013 0 15F THE DAVEY TREE EPRET COMPANY 51287.1 PWOD15FGAP POTAD2942023 0 15F THE DAVEY TREE EPRET COMPANY 51282.9 PWOD15FGAP POTAD294023 0 15F THE DAVEY TREE EPRET COMPANY 5128.2 PWOD15FGAP POBAD1798077 0 15F THE DAVEY TREE EPRET COMPANY 5128.2 PWOD15FGAP POBAD1798077 0 15F THE DAVEY TREE EPRET COMPANY 5128.2 PWOD15FGAP POBAD1798077 0 15F THE DAVEY TREE EPRET COMPANY 372.4 PWOD15FGAP POBAD1798077 0 15F THE DAVEY TREE EPRET COMPANY 247.4 PWOD15FGAP POBAD2780100 1 15F THE DAVEY TREE EPRET COMPANY 247.4 PWOD15FGAP POBAD3801010 1 15F THE DAVEY TREE EPRET COMPANY 247.4 PWOD15FGAP	2020	PO3019740004	03	15F	THE DAVEY TREE EXPERT COMPANY	5181.3 PWOD15FBDAS	BROWN'S DUMP ASH SITE TREE/PLANTING
POYAGOSACIAS 0.1 15F THE DAVEY TREE EXERT COMPANY 1610.5.2 PWOD15FGSZP POYAGOSACIOS 0.1 15F THE DAVEY TREE EXERT COMPANY 1610.5.2 PWOD15FGSZP POYAGOSACIOS 0.1 15F THE DAVEY TREE EXERT COMPANY 5287.7 PWOD15FGAVC POYAGOSACIOS 0.1 15F THE DAVEY TREE EXERT COMPANY 5287.7 PWOD15FGAVC POZAGOSACIOSO 0.1 15F THE DAVEY TREE EXERT COMPANY 3287.7 PWOD15FGAVC POZAGOSACIOSO 0.1 15F LEWIS TREE EXERT COMPANY 328.7 PWOD15FGAVC POSAGOSCIOSO 0.1 15F LEWIS TREE EXERT COMPANY 328.2 PWOD15FROW POSAGOSCIOSO 0.1 15F LEWIS TREE EXERT COMPANY 378.4 PWOD15FROW POSAGOSCIOSO 0.1 15F THE DAVEY TREE EXERT COMPANY 378.4 PWOD15FROW POSAGOSGOSO 0.1 15F THE DAVEY TREE EXERT COMPANY 378.4 PWOD15FROW POSAGOSGOSO 0.1 15F THE DAVEY TREE EXERT COMPANY 378.4 PWOD15FROW POSAGOSGOSO 0.1 15F THE DAVEY TREE EXERT COMPANY 378.4 PWOD15FROW	2020	PO3019740005	20	15F	THE DAVEY TREE EXPERT COMPANY	28759.64 PWOD15FFCAS	STH & CLEVELAND ASH STTE TREE/PLANTING
POTAGOSACIOS 13F THE DANEY TREE EXPERT COMPANY 616.52 PWOD15FASEP POTAGOSACIOS 10 15F THE DANEY TREE EXPERT COMPANY 6246.52 PWOD15FARP POTAGOSACIOS 10 15F THE DANEY TREE EXPERT COMPANY 528.17 PWOD15FARP POTAGOSACIOS 10 15F THE DANEY TREE EXPERT COMPANY 312.62 PWOD15FARP PODAGOSTOSO 10 15F LEWIS TREE EXPERT COMPANY 312.63 PWOD15FARP PODAGOSTOSO 10 15F LEWIS TREE EXPERT COMPANY 312.63 PWOD15FARP PODAGOSTOSO 11 15F LEWIS TREE EXPERT COMPANY 328.24 PWOD15FARP PODAGOSTOSO 11 15F PERNANDINA ANUCCH & STONE, LLC. 3928 PWOD15FARP PODAGOSTOSO 15F FERNANDINA ANUCCH & STONE, LLC. 3928 PWOD15FARP PODAGOSTOSO 15F FERNANDINA ANUCCH & STONE, LLC. 3928 PWOD15FARP PODAGOSGOSO 15F FERNANDINA ANUCCH & STONE, LLC. 3928 PWOD15FARP PODAGOSGOSO 15F PERNANDINA ANUCCH & STONE, LLC. 3928 PWOD15FARP PODAGOSGOSO 15F PERNANDINA ANUCCH & STONE,	2020	PO7A02942018	01	15F	THE DAVEY TREE EXPERT COMPANY	1836.42 PWOD15FOSABP	OLD ST.AUG AT BARTRAM PARK
PO7A02942021 01 15F THE DAVEY TREE EXPERT COMPANY 5287.17 PWOD15FA/TP PO7A02942023 01 15F THE DAVEY TREE EXPERT COMPANY 5287.17 PWOD15FA/TP PO7A02942025 01 15F THE DAVEY TREE EXPERT COMPANY 3126.58 PWOD15FANG PORA02942025 01 15F THE DAVEY TREE EXPERT COMPANY 100-037 PWOD15FROW POBA01798020 02 15F LEWIS TREE EXPERT COMPANY 100-037 PWOD15FROW POBA01798020 03 15F LEWIS TREE EXPERT COMPANY 100-037 PWOD15FROW POBA01798020 03 15F THE MANDINA MUICH & STONE, LLC. 39.28 PWOD15FROW POBA01798020 03 15F THE MONTY TREE EXPERT COMPANY 477.44 PWOD15FROW POBA01798020 03 15F THE DAVEY TREE EXPERT COMPANY 477.44 PWOD15FROW POBA01798010 01 15F THE DAVEY TREE EXPERT COMPANY 377.42 PWOD15FROW POBA01798010 01 15F THE DAVEY TREE EXPERT COMPANY 377.42 PWOD15FROW POBA01798010 01 15F THE DAVEY TREE EXPERT COMPANY 377.42 PWOD	2020	PO7A02942019	01	15F	THE DAVEY TREE EXPERT COMPANY	16105.92 PWOD15FKSCP	KING ST. PLANTING COLLEGE TO PARK
PO7A02942013 01 15F THE DANEY TREE EXPERT COMPANY 3126.38 PW00115FAAV PO7A02942023 01 15F THE DANEY TREE EXPERT COMPANY 3126.38 PW00115FAAV PO7A02942025 01 15F THE DANEY TREE EXPERT COMPANY 3126.38 PW00115FOW POBA01739019 03 15F LEWIS TREE SERVICE, INC. 1196653 PW00115FOW POBA01739020 03 15F ALLSTAR HRIGATION 3928 PW00115FOW POBA04739000 01 15F FERNARDINA ANUCIA & STONE, LLC. 3928 PW00115FOW POBA04739000 01 15F FERNARDINA ANUCIA & STONE, LLC. 3928 PW00115FOW POBA0575000 01 15F FERNARDINA ANUCIA & STONE, LLC. 3924 PW00115FOW POBA05051000 01 15F FERNARDINA ANUCIA & STONE, LLC. 3924 PW00115FOW POBA05051000 01 15F FERNARDINA ANUCIA & STONE, LLC. 23455.24 PW00115FOW POBA05051000 01 15F THE DANEY TREE EXPERT COMPANY 4024.24 PW00115FOW POBA05051010 01 15F THE DANEY TREE EXPERT COMPANY 24734.25 PW00115FOW </td <td>2020</td> <td>PO7A02942021</td> <td>01</td> <td>15F</td> <td>THE DAVEY TREE EXPERT COMPANY</td> <td>6246.52 PWOD15FATPP</td> <td>AVONDALE TREE PLANTING PLAN</td>	2020	PO7A02942021	01	15F	THE DAVEY TREE EXPERT COMPANY	6246.52 PWOD15FATPP	AVONDALE TREE PLANTING PLAN
PO7A02942025 01 15H THE DAVET TREE EPRET COMPANY 912.58 PWOD15FPRBB PO3A02942025 01 15F THE DAVET TREE EPRET COMPANY 942.3.4 PWOD15FPRBB POBA01798017 01 15F LEWIS TREE SERVICE, INC. 119865.68 PWMALJS POBA01798027 01 15F TELTATA BIRINGATION 119865.68 PWMALJS POBA01798027 01 15F TERNANDINA MULCH & STONE, LLC. 119865.68 PWMALJS POBA01750000 01 15F THE DAVET TREE EPRETT COMPANY 214.99 PWOD15FRAND POBA02801001 01 15F THE DAVET TREE EPRETT COMPANY 214.93 PWOD15FROW POBA02801002 01 15F THE DAVET TREE EPRETT COMPANY 214.94 PWOD15FROW POBA0280101 01 15F THE DAVET TREE EPRETT COMPANY 247.44 PWOD15FROW POBA0280101 01 15F THE DAVET TREE EPRETT COMPANY 247.94 PWOD15FROW POBA0280101 01 15F THE DAVET TREE EPRETT COMPANY 247.94 PWOD15FROW POBA0280101 01 15F THE DAVET TREE EPRETT COMPANY 247.94 PWOD15FROW <	2020	PO7A02942023	01	15F	THE DAVEY TREE EXPERT COMPANY	5287.17 PWOD15FLAVC	LENOX AVE. PLANTING VERNA TO CASSAT
POTAQ294202 01 THE DAVEY TREE EVENT COMPANY 9928.34 PWOD15FROW POBAQ1798037 01 15 LEWIS TREE SERVICE, INC. 11966.56 BWMML15F POBAQ1798037 01 15 FERNANDINA MULCLA & STONE, LLC. 3928 PWOD15FROW POBAQ4528000 02 15F FERNANDINA MULCLA & STONE, LLC. 392.49 PWOD15FROW POBAG055000 03 15F FERNANDINA MULCLA & STONE, LLC. 392.49 PWOD15FROW POBAG0515000 03 15F THE DAVET TREE EVERT COMPANY 477.44 PWOD15FROW POBAG0581003 10 15F THE DAVET TREE EVERT COMPANY 477.44 PWOD15FROW POBAG0581005 10 15F THE DAVET TREE EVERT COMPANY 409.34 L.42 PWOD15FROW POBAG0581010 10 15F THE DAVET TREE EVERT COMPANY 409.34 L.42 PWOD15FROW POBAG0581011 10 15F THE DAVET TREE EVERT COMPANY 247.84 EVWOD15FROW POBAG0581011 10 15F THE DAVET TREE EVERT COMPANY 247.84 EVWOD15FROW POBAG0581011 10 15F THE DAVET TREE EVERT COMPANY 243.95 EVWOD15FROW	2020	PO7A02942025	01	15N	THE DAVEY TREE EXPERT COMPANY	3126.58 PWOD15NHR	HARTS ROAD TREE PLANTING
POBAGISSON 13F LEWISTREE SERVICE, INC. 119663 A PWOD15FROW POBAGISSON 15F LEWISTREE SERVICE, INC. 11965.56 PWWOL15FROW POBAGISSONO 21 FERNANDINA MULCH & STONE, LLC. 3324 APWOD15FROW POBAGISSONO 21 FERNANDINA MULCH & STONE, LLC. 3324 APWOD15FROW POBAGISSONO 21 FERNANDINA MULCH & STONE, LLC. 3324 APWOD15FROW POBAGISSIONO 21 FERNANDINA MULCH & STONE, LLC. 3324 APWOD15FROW POBAGISSIONO 21 FERNANDINA MULCH & STONE, LLC. 3324 APWOD15FROW POBAGISSIONO 21 FERNANDINA MULCH & STONE, LLC. 34543.29 PWOD15FRAPR. POBAGISSIONO 21 FERNANDINA MULCH & STONE, LLC. 34543.29 PWOD15FRAPR. POBAGISSIONO 21 FERNANDINA MULCH & STONE, LLC. 3289.29 PWOD15FRAPR. POBAGISSIONO 21 FERNANDINA MULCH & STONE, LLC. 30239.2 PWML15F630CT POBAGISSIONO 21 FERNANDINA MULCH & STONE, LLC. 30239.2 PWML15F630CT POBAGISSIONO 21 55 FERNANDINA MULCH & STONE, LLC. 30239.2 PWML15F630CT POBAGISSIONO	2020	PO7A02942026	0.1	15F	THE DAVEY TREE EXPERT COMPANY	9428.34 PWODISFPRBB	PATTON RD AND BEACH BLVD TREE PLANTING
POBAGORATO 20 15F LEWISTREE SERVICE, INC. 1996-56 89 PWML15F POBAGOSTOGO 20 15F ALLSTAR BRIGATION 3928 PWOD15FWAND POBAGOSTOGOO 21 15F FERNANDINA MUCH & STONE, LLC. 3928 PWOD15FRAPR POBAGOSTOGOO 21 15F FERNANDINA MUCH & STONE, LLC. 3929.34 PWOD15FRAPR POBAGOSTOGOO 21 15F THE DAVET TREE EXPERT COMPANY 806.53 PWOD15FROW POBAGOSSIOGO 11 15F THE DAVET TREE EXPERT COMPANY 267.26 PWOD15FROW POBAGOSSIOGO 11 15F THE DAVET TREE EXPERT COMPANY 267.26 PWOD15FROW POBAGOSSIOGO 11 15F THE DAVET TREE EXPERT COMPANY 267.26 PWOD15FROW POBAGOSSIOGO 11 15F THE DAVET TREE EXPERT COMPANY 267.26 PWOD15FROW POBAGOSSIOGO 11 15F THE DAVET TREE EXPERT COMPANY 267.26 PWOD15FROW POBAGOSSIOGO 11 15F THE DAVET TREE EXPERT COMPANY 267.26 PWOD15FROW POBAGOSSIOGO 11 15F FERNANDINA MUCH & STONE, LLC 2739.24 PWOD15FROW	2020	POSA01798019	03	15F	LEWIS TREE SERVICE, INC.	10609.7 PWOD15FROW	COUNTY-WIDE TREE PROG-RIGHT OF WAY
POSADAGISSONO 01 15F ALLSTAR IRRIGATION 3928 PWOD15FROW POSADAGISSONO 15 FERNANDIAN ANUCHA & STONE, LLC. 8066.35 PWOD15FRANRD POSADAGISCONO 15 FERNANDIAN ANUCHA & STONE, LLC. 23459.24 PWOD15FRAPRI POSADAGISCONO 15 FERNANDIAN ANUCHA & STONE, LLC. 23459.24 PWOD15FRAPRI POSADAGISCONO 15 FERNANDIAN ANUCHA & STONE, LLC. 23459.24 PWOD15FRAPRI POSADAGISCONO 15 FERNANDIAN ANUCHA & STONE, LLC. 23459.24 PWOD15FRAPRI POSADAGISCONO 15 FERNANDIAN ANUCHA & STONE, LLC. 23459.24 PWOD15FRAPRI POSADAGISCONO 15 FERNANDIAN ANUCHA & STONE, LLC. 23459.24 PWOD15FRAPRI POSADAGISCONO 15 FERNANDIAN ANUCHA & STONE, LLC. 23459.24 PWOD15FRAPRI POSADAGISCONO 15 FERNANDIAN ANUCHA & STONE, LLC. 23459.24 PWOD15FRAPRI POSADAGISCONO 15 FERNANDIAN ANUCHA & STONE, LLC. 23459.24 PWOD15FRAPRI POSADAGISCONO 15 FERNANDIAN ANUCHA & STONE, LLC. 23450.26 PWOD15FRAPRI POSADAGISCONO 15 FERNANDIAN ANUCHA & STONE, LLC. 23450.26 PWOD15FRAPRI <td>2020</td> <td>PO8A01798027</td> <td>01</td> <td>15F</td> <td>LEWIS TREE SERVICE, INC.</td> <td>119865.68 PWML15F</td> <td>TREE MAINTENANCE</td>	2020	PO8A01798027	01	15F	LEWIS TREE SERVICE, INC.	119865.68 PWML15F	TREE MAINTENANCE
POSADSSSZOODO 13F FERNANDINA MULCH & STONE, LLC. 383-49 ΦVOD15FRANHD POSADSSZOODO 13 FERNANDINA MULCH & STONE, LLC. 333-49 ΦVOD15FRAPE POSADSSSZOODO 13 FERNANDINA MULCH & STONE, LLC. 333-49 ΦVOD15FRAPE POSADSBSBIOGS 11 15 THE DAVEY TREE EXPERT COMPANY 477-44 ΦVOD15FROW POSADSBSBIOGS 11 15 THE DAVEY TREE EXPERT COMPANY 247.24 FAWOD15FROW POSADSBSBIOGS 11 15 THE DAVEY TREE EXPERT COMPANY 247.24 FAWOD15FROW POSADSBSBIOGS 11 15 THE DAVEY TREE EXPERT COMPANY 247.24 FAWOD15FROW POSADSBSBIOGS 11 15 THE DAVEY TREE EXPERT COMPANY 247.24 FAWOD15FROW POSADSBSBIOGS 11 15 THE DAVEY TREE EXPERT COMPANY 247.24 FAWOD15FROW POSADSBSBIOGS 11 15 THE DAVEY TREE EXPERT COMPANY 247.24 FAWOD15FROW POSADSBSBG-4010 11 15 THE DAVEY TREE EXPERT COMPANY 247.24 FAWOD15FROW POSADSBG-4011 11 15 THE DAVEY TREE EXPERT COMPANY 247.24 FAWOD15FROW P	2020	PO9A04239000	0.2	15F	ALLSTAR IRRIGATION	3928 PWOD15FROW	COUNTY-WIDE TREE PROG-RIGHT OF WAY
POSAGOSSO000 0.2 15N FERNANDINA MULCH & STONE, LLC. 2331.49 PWOD15HMANRD POSAGOSSO000 0.1 15F THE DAVEY TREE EXPERT COMPANY 415431.59 PWOD15FROW POSAGOSGIOGA 0.1 15F THE DAVEY TREE EXPERT COMPANY 477.44 PWOD15FROW POSAGOSGIOGA 0.1 15F THE DAVEY TREE EXPERT COMPANY 477.44 PWOD15FROW POSAGOSGIOGA 0.1 15F THE DAVEY TREE EXPERT COMPANY 247749 5.2 PWOD15FROW POSAGOSGIOGA 0.1 15F THE DAVEY TREE EXPERT COMPANY 247749 5.2 PWOD15FRTOW POSAGOSGIOGA 0.1 15F THE DAVEY TREE EXPERT COMPANY 247749 5.2 PWOD15FRTOW POSAGOSGIOGA 0.1 15F THE DAVEY TREE EXPERT COMPANY 247749 5.2 PWOD15FRTOW POSAGOSGIOGA 0.1 15F THE DAVEY TREE EXPERT COMPANY 2200.2 BWOD15FRTOW POSAGOSGIOGA 0.1 15F THE DAVEY TREE EXPERT COMPANY 2200.2 BWOD15FRTOW POSAGOSGAGOGA 0.1 15F THE DAVEY TREE EXPERT COMPANY 2200.2 BWOD15FRTOW POSAGOSGAGOGA 0.1 15F FERNANDINA MULCH	2020	PO9A05520000	01	15F	FERNANDINA MULCH & STONE, LLC.	8066.35 PWODISFMANRD	MANDARIN ROAD TREE PLANTING
POSAGOSOSO 11 SF FERNANDINA MULCH & STONE, LLC. 23459.24 PWOD15FRAPRIP POSAGOSOSIODO 11 SF THE DAVEY TREE EXPERT COMPANY 415431.59 PWOD15FRAPRIL POSAGOSOSIODO 11 SF THE DAVEY TREE EXPERT COMPANY 477.44 PWOD15FROW POSAGOSOSIODO 11 SF THE DAVEY TREE EXPERT COMPANY 477.44 PWOD15FROW POSAGOSOSIODO 11 SF THE DAVEY TREE EXPERT COMPANY 267.26 PWOD15FROW POSAGOSOSIODO 11 SF THE DAVEY TREE EXPERT COMPANY 247.42 PWOD15FLTPP POSAGOSOSIOLO 11 SF THE DAVEY TREE EXPERT COMPANY 2403.29 PWOD15FLTPP POSAGOSOSIOLO 11 SF THE DAVEY TREE EXPERT COMPANY 2403.29 PWOD15FLTPP POSAGOSOSIOLO 11 SF THE DAVEY TREE EXPERT COMPANY 2202.62 PWOD15FLTPP POSAGOSOSOSOSOSOSOSOSOSOSOSOSOSOSOSOSOSOS	2020	PO9A05520000	07	15N	FERNANDINA MULCH & STONE, LLC.	3321.49 PWOD15NMANRD	MANDARIN ROAD TREE PLANTING
POSAGBSG1001 01 15F THE DAVEY TREE EXPERT COMPANY 415431.59 PWOD15FROW POSAGBSG1003 01 15F THE DAVEY TREE EXPERT COMPANY 2873 49 WOD15FROW POSAGBSG1006 01 15F THE DAVEY TREE EXPERT COMPANY 247749 52 PWOD15FROW POSAGBSG1006 01 15F THE DAVEY TREE EXPERT COMPANY 247749 52 PWOD15FLTPP POSAGBSG1007 01 15F THE DAVEY TREE EXPERT COMPANY 247749 52 PWOD15FLTPP POSAGBG1010 01 15F THE DAVEY TREE EXPERT COMPANY 2402.29 PWOD15FLTTPP POSAGBG1011 01 15F THE DAVEY TREE EXPERT COMPANY 2672.62 PWOD15FLTTPP POSAGBG1012 01 15F THE DAVEY TREE EXPERT COMPANY 2673.62 PWOD15FGTPP POSAGBG4010 01 15F THE DAVEY TREE EXPERT COMPANY 2673.62 PWOD15FGTPP POSAGBG4010 01 15F THE DAVEY TREE EXPERT COMPANY 2700.52 PWOD15FGTPP POSAGBG4010 01 15F FERNANDINA MUCH & STONE, LLC. 30259.2 PWML15FG30CT POSAGBG4012 01 15F FERNANDINA MUCH & STONE, LLC.	2020	PO9A06015000	01	15F	FERNANDINA MULCH & STONE, LLC.	23459.24 PWOD15FSPRTP	SPRINGFIELD PRESERVATION TREE PLANTING
POSAGBSGADOS 15F THE DAVEY TREE EXPERT COMPANY 878.4 PWOD15FROW POSAGBSGADOS 1 15F THE DAVEY TREE EXPERT COMPANY 247744 PWOD15FROW POSAGBSGADOS 1 15F THE DAVEY TREE EXPERT COMPANY 247744 S.2 PWOD15FROW POSAGBSGADOS 1 15F THE DAVEY TREE EXPERT COMPANY 247744 S.2 PWOD15FROW POSAGBSGADOS 1 15F THE DAVEY TREE EXPERT COMPANY 247744 S.2 PWOD15FROW POSAGBSGADOS 1 15F THE DAVEY TREE EXPERT COMPANY 247744 S.2 PWOD15FROW POSAGBSGADOS 1 15F THE DAVEY TREE EXPERT COMPANY 26934.42 PWOD15FROW POSAGBSGADOS 1 15F THE DAVEY TREE EXPERT COMPANY 26934.42 PWOD15FROW POSAGBSGADOS 1 15F THE DAVEY TREE EXPERT COMPANY 26934.42 PWOD15FROW POSAGBSGADOS 1 15F TERNANDINA MULCH & STONE, LLC. 38937.2 PWML15F63OCT POSAGBSGADOS 0 15F TERNANDINA MULCH & STONE, LLC. 24856.508 PWML15F63OCT POSAGBSGADOS 0 15F TERNANDINA MULCH & STONE, LLC. 25936.77 PWM	2020	PO9A08081001	01	15F	THE DAVEY TREE EXPERT COMPANY	415431.59 PWOD15FRAPRL	RIVERSIDE AVONDALE PRES - RELEAF
РОЗАGREGIOGA 01 15F THE DAVEY TREE EXPERT COMPANY 477.44 PWOD15FROW POSAGREGIOGS 01 15F THE DAVEY TREE EXPERT COMPANY 2607.26 PWOD15FROW POSAGREGIOG 01 15F THE DAVEY TREE EXPERT COMPANY 408.29 PWOD15FLTPP POSAGREGIOG 01 15F THE DAVEY TREE EXPERT COMPANY 408.24 PWOD15FROW POSAGREGIOG 01 15F THE DAVEY TREE EXPERT COMPANY 2831.02 PWOD15FROW POSAGREGIOG 01 15F THE DAVEY TREE EXPERT COMPANY 2831.02 PWOD15FROW POSAGREGIOG 01 15F THE DAVEY TREE EXPERT COMPANY 2831.02 PWOD15FROW POSAGREGIOG 01 15F THE DAVEY TREE EXPERT COMPANY 2831.02 PWOD15FROW POSAGREGIOG 01 15F TERNANDINA MULCH & STONE, LLC. 3801.0259.2 PWML15F630CT POSAGREGIOG 01 15F FERNANDINA MULCH & STONE, LLC. 27198 PWML15F630CT POSAGREGIOG 01 15F FERNANDINA MULCH & STONE, LLC. 3905.2 PWML15F630CT POSAGREGIOG 01 15F FERNANDINA MULCH & STONE, LLC. 390	2020	PO9A08081003	01	15F	THE DAVEY TREE EXPERT COMPANY	878.4 PWOD15FROW	COUNTY-WIDE TREE PROG-RIGHT OF WAY
POSAGBBBIODS 01 15F THE DAVEY TREE EXPERT COMPANY 2607.26 PWOD15FROW POSAGBBBIODS 01 15F THE DAVEY TREE EXPERT COMPANY 408.29 PWOD15FLTPP POSAGBBBIODD 01 15F THE DAVEY TREE EXPERT COMPANY 409.24 2 PWOD15FLTPP POSAGBBBIOLI 01 15F THE DAVEY TREE EXPERT COMPANY 269.10.2 PWOD15FRITPP POSAGBBBIOLI 01 15F THE DAVEY TREE EXPERT COMPANY 269.10.2 PWOD15FRITPP POSAGBBBIOLI 01 15F THE DAVEY TREE EXPERT COMPANY 269.10.2 PWOD15FRITPP POSAGBBBIOLI 01 15F THE DAVEY TREE EXPERT COMPANY 269.10.2 PWOD15FRITPP POSAGBGAGOLI 01 15F FERNAMDINA MULCH & STONE, LLC. 10897.2 PWOD15FRITPP POSAGBGAGOLI 01 15F FERNAMDINA MULCH & STONE, LLC. 24955.0 PWML15F630CT POSAGBGAGOLI 01 15F FERNAMDINA MULCH & STONE, LLC. 39437.7 F PWML15F630CT POSAGBGAGOLI 01 15F FERNAMDINA MULCH & STONE, LLC. 39006.2 A PWML15F630CT POSAGBGAGOLI 01 15F FERNAMDINA MULCH &	2020	PO9A08081004	10	15F	THE DAVEY TREE EXPERT COMPANY	477.44 PWOD15FROW	COUNTY-WIDE TREE PROG-RIGHT OF WAY
POSAGEGRATION 15F THE DAVEY TREE EXPERT COMPANY 247749.52 PWOD15FLT7PP POSAGEGRATION 15 THE DAVEY TREE EXPERT COMPANY 4092.9 PWOD15FLT7PP POSAGEGRATION 15 THE DAVEY TREE EXPERT COMPANY 12020.6 PWOD15FLT7PP POSAGEGRATION 15 THE DAVEY TREE EXPERT COMPANY 2831.02 PWOD15FLT7PP POSAGEGRATION 15 THE DAVEY TREE EXPERT COMPANY 2839.02 PWOD15FROW POSAGEGRATION 15 THE DAVEY TREE EXPERT COMPANY 2839.02 PWOD15FROW POSAGEGRATION 15 THE DAVEY TREE EXPERT COMPANY 2839.02 PWOD15FLTTPP POSAGEGRATON 15 TERNANDINA MULCH & STONE, LLC. 6189.28 PWOD15FLTTPP POSAGEGRATON 15 FERNANDINA MULCH & STONE, LLC. 24856.08 PWML15F630CT POSAGEGRATON 15 FERNANDINA MULCH & STONE, LLC. 24856.08 PWML15F630CT POSAGEGRATON 15 FERNANDINA MULCH & STONE, LLC. 23397.76 PWML15F630CT POSAGEGRATON 15 FERNANDINA MULCH & STONE, LLC. 19076.4 PWML15F630CT POSAGEGRATON 15 FERNANDINA MULCH & STONE, LLC. 23062.3 PWML15F630CT POSAGEG	2020	PO9A08081005	10	15F	THE DAVEY TREE EXPERT COMPANY	2607,26 PWOD15FROW	COUNTY-WIDE TREE PROG-RIGHT OF WAY
POSAGEGABIOOT 0.1 1.5F THE DAVEY TREE EXPERT COMPANY 4082.9 PWOD15FLTPP POSAGEGBRIOD 0.1 1.5F THE DAVEY TREE EXPERT COMPANY 12420.2 62 PWOD15FRINB POSAGEGBRIOL 0.1 1.5F THE DAVEY TREE EXPERT COMPANY 263816.3 PWOD15FROW POSAGEGRIOL 0.1 1.5F THE DAVEY TREE EXPERT COMPANY 263816.2 PWOD15FROW POSAGEGALOL 0.1 1.5F THE DAVEY TREE EXPERT COMPANY 26381.0 Z PWOD15FROW POSAGEGALOL 0.1 1.5F THE DAVEY TREE EXPERT COMPANY 26381.0 Z PWOD15FROW POSAGEGALOL 0.1 1.5F FERNANDINA MULCH & STONE, LLC. 30259.2 PWOD15FRTOW POSAGEGALOL 0.1 1.5F FERNANDINA MULCH & STONE, LLC. 2485.0 B PWML15F630CT POSAGEGALOL 0.1 1.5F FERNANDINA MULCH & STONE, LLC. 27198 PWML15F630CT POSAGEGALOL 0.1 1.5F FERNANDINA MULCH & STONE, LLC. 3236.4 PWML15F630CT POSAGEGALOL 0.1 1.5F FERNANDINA MULCH & STONE, LLC. 3304.4 PWML15F630CT POSAGEGALOL 0.1 1.5F FERNANDINA M	2020	PO9A08081006	01	15F	THE DAVEY TREE EXPERT COMPANY	247749.52 PWOD15FLTTPP	LEVEL 2 TREE PLANTING PROGRAM
PO9AG8801009 01 15F THE DAVEY TREE EXPERT COMPANY PROBABIOL 409341.42 PWOD15FRTRP PO9AG880101 PO9AG880101 01 15F THE DAVEY TREE EXPERT COMPANY PROGABBASIOL 134202.62 PWOD15FRTRP PO9AG880101 PO9AG880101 01 15F THE DAVEY TREE EXPERT COMPANY PROGABBASIOL 134202.62 PWOD15FRTRP PO9AG864401 PO9AG8801012 01 15F THE DAVEY TREE EXPERT COMPANY PROGABBASIOL 137433.97 PWOD15FROW PO9AG864401 PO9AG864401 01 15F FERNANDINA MULCH & STONE, ILC. 6189 28 PWOD15FRTPP PO9AG864401 PO9AG864401 01 15F FERNANDINA MULCH & STONE, ILC. 24856.08 PWMIL15F630CT PO9AG864401 PO9AG864401 01 15F FERNANDINA MULCH & STONE, ILC. 24856.08 PWMIL15F630CT PO9AG864401 PO9AG864401 01 15F FERNANDINA MULCH & STONE, ILC. 27138 PWMIL15F630CT PO9AG864401 PO9AG864401 01 15F FERNANDINA MULCH & STONE, ILC. 39467.48 PWMIL15F630CT PO9AG864402 PO9AG864402 01 15F FERNANDINA MULCH & STONE, ILC. 390A7.66 PWMIL15F630CT PO9AG864402 PO9AG864402 01 15F FERNANDINA MULCH & STONE, I	2020	PO9A08081007	10	15F	THE DAVEY TREE EXPERT COMPANY	4082.9 PWOD15FLTTPP	LEVEL 2 TREE PLANTING PROGRAM
POGAGESAGIO 01 15F THE DAVEY TREE EXPERT COMPANY 12420.2 62 PWOD15FLTPP POGAGESIOII 01 15F THE DAVEY TREE EXPERT COMPANY 269.102 PWOD15FROW POGAGEGATOII 01 15F THE DAVEY TREE EXPERT COMPANY 1289.102 PWOD15FLTPP POGAGEGATOIC 01 15F FERNANDINA MULCH & STONE, LLC. 61888 BP PWOD15FLTTPP POGAGEGATOIL 01 15F FERNANDINA MULCH & STONE, LLC. 61888 BP PWOL15FROW POGAGEGATOIL 01 15F FERNANDINA MULCH & STONE, LLC. 30259.2 PWML15FG3OCT POGAGEGATOIL 01 15F FERNANDINA MULCH & STONE, LLC. 24856.08 PWML15FG3OCT POGAGEGATOIL 01 15F FERNANDINA MULCH & STONE, LLC. 3062.38 PWML15FG3OCT POGAGEGATOIL 01 15F FERNANDINA MULCH & STONE, LLC. 3062.38 PWML15FG3OCT POGAGEGATOIL 01 15F FERNANDINA MULCH & STONE, LLC. 3062.38 PWML15FG3OCT POGAGEGATOIL 01 15F FERNANDINA MULCH & STONE, LLC. 3062.38 PWML15FG3OCT POGAGEGATOIL 01 15F FERNANDINA MULCH & S	2020	PO9A08081009	01	15F	THE DAVEY TREE EXPERT COMPANY	409341.42 PWOD15FMRB	MONCRIEF RD BEAUTIFICATION PROJECT
POGAGESAGIOL 01 15F THE DAVEY TREE EXPERT COMPANY 263836.95 PWODISFDRP POGAGESAGIOL 01 15F THE DAVEY TREE EXPERT COMPANY 2891.02 PWODISFROW POGAGESAGOS 01 15F THE DAVEY TREE EXPERT COMPANY 117483.97 PWODISFROW POGAGESAGOS 01 15F FERNANDINA MULCH & STONE, LLC. 61889.88 PWODISFRTTPP POGAGESAGOI 01 15F FERNANDINA MULCH & STONE, LLC. 30259.2 PWML15F63OCT POGAGESAGOI 01 15F FERNANDINA MULCH & STONE, LLC. 24856.08 PWML15F63OCT POGAGESAGOIS 01 15F FERNANDINA MULCH & STONE, LLC. 27856.08 PWML15F63OCT POGAGESAGOIS 01 15F FERNANDINA MULCH & STONE, LLC. 30062.88 PWML15F63OCT POGAGESAGOIS 01 15F FERNANDINA MULCH & STONE, LLC. 30062.88 PWML15F63OCT POGAGESGAGOIS 01 15F FERNANDINA MULCH & STONE, LLC. 65366.4 PWML15F63OCT POGAGESGAGOIS 01 15F FERNANDINA MULCH & STONE, LLC. 23887.76 PWML15F63OCT POGAGESGAGOIS 01 15F FERNANDINA MULCH	2020	PO9A08081010	10	15F	THE DAVEY TREE EXPERT COMPANY	124202 62 PWOD15FLTTPP	LEVEL 2 TREE PLANTING PROGRAM
PO9A08081012 01 15F THE DAVEY TREE EXPERT COMPANY 289.L02 PWOD15FROW PO9A08081013 01 15F FERNANDINA MULCH & STONE, LLC. 10897.2 PWOD15FLTTPP PO9A08644006 01 15F FERNANDINA MULCH & STONE, LLC. 6189.8 PWOD15FLTTPP PO9A08644012 01 15F FERNANDINA MULCH & STONE, LLC. 30259.2 PWML15F630CT PO9A08644013 01 15F FERNANDINA MULCH & STONE, LLC. 24856.08 PWML15F630CT PO9A08644014 01 15F FERNANDINA MULCH & STONE, LLC. 30437.76 PWML15F630CT PO9A08644016 01 15F FERNANDINA MULCH & STONE, LLC. 33437.76 PWML15F630CT PO9A08644016 01 15F FERNANDINA MULCH & STONE, LLC. 33062.88 PWML15F630CT PO9A08644018 01 15F FERNANDINA MULCH & STONE, LLC. 6336.76 PWML15F630CT PO9A08644020 01 15F FERNANDINA MULCH & STONE, LLC. 6336.44 PWML15F630CT PO9A08644022 01 15F FERNANDINA MULCH & STONE, LLC. 23005.2 PWML15F630CT PO9A08644022 01 15F FERNANDINA MULCH	2020	PO9A08081011	01	15F	THE DAVEY TREE EXPERT COMPANY	263B36.95 PWOD15FD8TP	DISTRICT 8 TREE PLANTING
PO9AD864013 01 15F THE DAVEY TREE EXPERT COMPANY 117433.97 PWOD15FLTPP PO9AD8644006 01 15F FERNANDINA MULCH & STONE, LLC. 6189.38 PWOD15FLTPP PO9AD8644012 01 15F FERNANDINA MULCH & STONE, LLC. 30259.2 PWML15F630CT PO9AD8644012 01 15F FERNANDINA MULCH & STONE, LLC. 24856.08 PWML15F630CT PO9AD8644013 01 15F FERNANDINA MULCH & STONE, LLC. 27138 PWML15F630CT PO9AD8644015 01 15F FERNANDINA MULCH & STONE, LLC. 37138 PWML15F630CT PO9AD8644016 01 15F FERNANDINA MULCH & STONE, LLC. 390437.76 PWML15F630CT PO9AD8644018 01 15F FERNANDINA MULCH & STONE, LLC. 33062.38 PWML15F630CT PO9AD8644020 01 15F FERNANDINA MULCH & STONE, LLC. 63366.4 PWML15F630CT PO9AD8644022 01 15F FERNANDINA MULCH & STONE, LLC. 248621.2 PWML15F630CT PO9AD8644022 01 15F FERNANDINA MULCH & STON	2020	PO9A08081012	01	15F	THE DAVEY TREE EXPERT COMPANY	2891.02 PWOD15FROW	COUNTY-WIDE TREE PROG-RIGHT OF WAY
PO9AD8644006 01 15F FERNANDINA MULCH & STONE, LLC 6189.88 PWOD15FROW PO9AD8644010 01 15F FERNANDINA MULCH & STONE, LLC 6189.88 PWOD15FLTTPP PO9AD8644011 01 15F FERNANDINA MULCH & STONE, LLC 24856.08 PWML15F630CT PO9AD8644013 01 15F FERNANDINA MULCH & STONE, LLC 24856.08 PWML15F630CT PO9AD8644015 01 15F FERNANDINA MULCH & STONE, LLC 3798 PWML15F630CT PO9AD8644015 01 15F FERNANDINA MULCH & STONE, LLC 39437.76 PWML15F630CT PO9AD8644018 01 15F FERNANDINA MULCH & STONE, LLC 39062.88 PWML15F630CT PO9AD8644018 01 15F FERNANDINA MULCH & STONE, LLC 3338.76 PWML15F630CT PO9AD8644020 01 15F FERNANDINA MULCH & STONE, LLC 65366.4 PWML15F630CT PO9AD8644022 01 15F FERNANDINA MULCH & STONE, LLC 38024.4 PWML15F630CT PO9AD8644022 01 15F FERNANDINA MULCH & STONE, LLC 380	2020	PO9A08081013	10	15F	THE DAVEY TREE EXPERT COMPANY	117483.97 PWOD15fLTTPP	LEVEL 2 TREE PLANTING PROGRAM
PO9AD8644010 01 15F FERNANDINA MULCH & STONE, ILC. 6189 B8 PWOD15FLTTPP PO9AD8644011 01 15F FERNANDINA MULCH & STONE, ILC. 30259.2 PWML15F630CT PO9AD8644012 01 15F FERNANDINA MULCH & STONE, ILC. 17343.6 PWML15F630CT PO9AD8644015 01 15F FERNANDINA MULCH & STONE, ILC. 27198 PWML15F630CT PO9AD8644015 01 15F FERNANDINA MULCH & STONE, ILC. 39437.76 PWML15F630CT PO9AD8644016 01 15F FERNANDINA MULCH & STONE, ILC. 39437.76 PWML15F630CT PO9AD8644018 01 15F FERNANDINA MULCH & STONE, ILC. 3906.64 PWML15F630CT PO9AD8644018 01 15F FERNANDINA MULCH & STONE, ILC. 33387.76 PWML15F630CT PO9AD8644020 01 15F FERNANDINA MULCH & STONE, ILC. 3606.28 PWML15F630CT PO9AD8644022 01 15F FERNANDINA MULCH & STONE, ILC. 38024.4 PWML15F630CT PO9AD8644022 01 15F FERNANDINA MULCH & STONE, ILC. 38024.4 PWML15F630CT PO9AD8644022 01 15F FERNANDINA MULC	2020	PO9A08644006	10	15F	FERNANDINA MULCH & STONE, LLC.	10897.2 PWOD15FROW	COUNTY-WIDE TREE PROG-RIGHT OF WAY
POSAD8644011 01 15F FERNANDINA MULCH & STONE, ILC. 30259.2 PWMIL15F630CT POSAD8644012 01 15F FERNANDINA MULCH & STONE, ILC. 24856.08 PWMIL15F630CT POSAD8644013 01 15F FERNANDINA MULCH & STONE, ILC. 27138 PWMIL15F630CT POSAD8644015 01 15F FERNANDINA MULCH & STONE, ILC. 39437.76 PWMIL15F630CT POSAD8644016 01 15F FERNANDINA MULCH & STONE, ILC. 39062.88 PWMIL15F630CT POSAD8644018 01 15F FERNANDINA MULCH & STONE, ILC. 33387.76 PWMIL15F630CT POSAD8644019 01 15F FERNANDINA MULCH & STONE, ILC. 23387.76 PWMIL15F630CT POSAD8644020 01 15F FERNANDINA MULCH & STONE, ILC. 8306.64 PWMIL15F630CT POSAD8644020 01 15F FERNANDINA MULCH & STONE, ILC. 38024.4 PWMIL15F630CT POSAD8644022 01 15F FERNANDINA MULCH & STONE, ILC. 38024.4 PWMIL15F630CT POSAD8644022 01 15F FERNANDINA MULCH & STONE,	2020	PO9A08644010	10	15F	FERNANDINA MULCH & STONE, LLC.	6189.88 PWOD15FLTTPP	LEVEL 2 TREE PLANTING PROGRAM
PO9AD8644012 01 15F FERNANDINA MULCH & STONE, ILC. 24856.08 PWMI15F630CT PO9AD8644013 01 15F FERNANDINA MULCH & STONE, ILC. 17343.6 PWMI15F630CT PO9AD8644015 01 15F FERNANDINA MULCH & STONE, ILC. 39437.76 PWMI15F630CT PO9AD8644016 01 15F FERNANDINA MULCH & STONE, ILC. 3962.38 PWMI15F630CT PO9AD8644016 01 15F FERNANDINA MULCH & STONE, ILC. 30076.64 PWMI15F630CT PO9AD8644019 01 15F FERNANDINA MULCH & STONE, ILC. 23387.76 PWMI15F630CT PO9AD8644020 01 15F FERNANDINA MULCH & STONE, ILC. 65366.4 PWMI15F630CT PO9AD8644020 01 15F FERNANDINA MULCH & STONE, ILC. 28905.2 PWMI15F630CT PO9AD8644020 01 15F FERNANDINA MULCH & STONE, ILC. 28505.2 PWMI15F630CT PO9AD8644020 01 15F FERNANDINA MULCH & STONE, ILC. 238517.2 PWMI15F630CT PO9AD8644024 01 15F FERNANDINA MULCH	2020	PO9A08644011	10	15F	FERNANDINA MULCH & STONE, LLC.	30259.2 PWML15F630CT	630-CITY TREE PLANTING PROG
PO9AD8644013 0.1 15F FERNANDINA MULCH & STONE, LLC. 17343.6 PWML15F630CT PO9AD8644014 0.1 15F FERNANDINA MULCH & STONE, LLC. 27198 PWML15F630CT PO9AD8644015 0.1 15F FERNANDINA MULCH & STONE, LLC. 3066.289 PWML15F630CT PO9AD8644016 0.1 15F FERNANDINA MULCH & STONE, LLC. 3066.289 PWML15F630CT PO9AD8644016 0.1 15F FERNANDINA MULCH & STONE, LLC. 23387.76 PWML15F630CT PO9AD8644020 0.1 15F FERNANDINA MULCH & STONE, LLC. 65366.4 PWML15F630CT PO9AD8644020 0.1 15F FERNANDINA MULCH & STONE, LLC. 38024.4 PWML15F630CT PO9AD8644020 0.1 15F FERNANDINA MULCH & STONE, LLC. 26905.2 PWML15F630CT PO9AD8644022 0.1 15F FERNANDINA MULCH & STONE, LLC. 25851.2 PWML15F630CT PO9AD8644024 0.1 15F FERNANDINA MULCH & STONE, LLC. 258517.2 PWML15F630CT PO9AD8644025 0.1 15F FERNANDINA MULCH & STONE, LLC. 33679.2 PWMD15FROW PO9AD8644026 0.1 15F FERN	2020	PO9A08644012	01	15F	FERNANDINA MULCH & STONE, LLC.	24856.08 PWML15F630CT	630-CITY TREE PLANTING PROG
PO9AD8644014 01 15F FERNANDINA MUICH & STONE, ILC 39437.76 PWM115F630CT	2020	PO9A08644013	01	15F	FERNANDINA MULCH & STONE, LLC.	17343.6 PWML15F630CT	630-CITY TREE PLANTING PROG
PO9AD8644015 0.1 15F FERNANDINA MULCH & STONE, LLC 39437.76 PWML15F630CT PO9AD8644016 0.1 15F FERNANDINA MULCH & STONE, LLC 13076.64 PWML15F630CT PO9AD8644017 0.1 15F FERNANDINA MULCH & STONE, LLC 23387.76 PWML15F630CT PO9AD8644020 0.1 15F FERNANDINA MULCH & STONE, LLC 65366.4 PWML15F630CT PO9AD8644020 0.1 15F FERNANDINA MULCH & STONE, LLC 26936.2 PWML15F630CT PO9AD8644020 0.1 15F FERNANDINA MULCH & STONE, LLC 26936.2 PWML15F630CT PO9AD8644020 0.1 15F FERNANDINA MULCH & STONE, LLC 26936.2 PWML15F630CT PO9AD8644020 0.1 15F FERNANDINA MULCH & STONE, LLC 288517.2 PWML15F630CT PO9AD8644020 0.1 15F FERNANDINA MULCH & STONE, LLC 288517.2 PWD015FROW PO9AD8644026 0.1 15F FERNANDINA MULCH & STONE, LLC 39579.2 PWD015FROW PO9AD8644026 0.1 15F FERNANDINA MULCH & S	2020	PO9A08644014	01	15F	FERNANDINA MULCH & STONE, LLC.	27198 PWML15F630CT	630-CITY TREE PLANTING PROG
POGAD8644016 0.1 15F FERNANDINA MULCH & STONE, LLC. 30062.88 PWML15F630CT POGAD8644017 0.1 15F FERNANDINA MULCH & STONE, LLC. 23387.76 PWML15F630CT POGAD8644018 0.1 15F FERNANDINA MULCH & STONE, LLC. 65366.4 PWML15F630CT POGAD8644020 0.1 15F FERNANDINA MULCH & STONE, LLC. 63387.76 PWML15F630CT POGAD8644020 0.1 15F FERNANDINA MULCH & STONE, LLC. 26905.2 PWML15F630CT POGAD8644020 0.1 15F FERNANDINA MULCH & STONE, LLC. 38024.4 PWML15F630CT POGAD8644020 0.1 15F FERNANDINA MULCH & STONE, LLC. 286517.2 PWML15F630CT POGAD8644020 0.1 15F FERNANDINA MULCH & STONE, LLC. 286517.2 PWML15F630CT POGAD8644020 0.1 15F FERNANDINA MULCH & STONE, LLC. 38024.4 PWML15F630CT POGAD8644020 0.1 15F FERNANDINA MULCH & STONE, LLC. 393679.2 PWDD15FROW POGAD8644020 0.1 15F FERNANDINA MULCH & STONE, LLC. 393679.2 PWD015FROW POGAD8644020 0.1 15F F	2020	PO9A08644015	01	15F	FERNANDINA MULCH & STONE, LLC.	39437.76 PWML15F630CT	630-CITY TREE PLANTING PROG
POGAD8644017 0.1 15F FERNANDINA MULCH & STONE, LLC. 19076.64 PWML15F630CT POGAD8644018 0.1 15F FERNANDINA MULCH & STONE, LLC. 63366.4 PWML15F630CT POGAD8644019 0.1 15F FERNANDINA MULCH & STONE, LLC. 63366.4 PWML15F630CT POGAD8644020 0.1 15F FERNANDINA MULCH & STONE, LLC. 26905.2 PWML15F630CT POGAD8644020 0.1 15F FERNANDINA MULCH & STONE, LLC. 38024.4 PWML15F630CT POGAD8644020 0.1 15F FERNANDINA MULCH & STONE, LLC. 288517.2 PWML15F630CT POGAD8644020 0.1 15F FERNANDINA MULCH & STONE, LLC. 238517.2 PWML15F630CT POGAD8644020 0.1 15F FERNANDINA MULCH & STONE, LLC. 147562.8 PWD015FROW POGAD8644020 0.1 15F FERNANDINA MULCH & STONE, LLC. 33679.2 PWD015FROW POGAD8644020 0.1 15F FERNANDINA MULCH & STONE, LLC. 37562.8 PWD015FROW POGAD8644020 0.1 15F FERNANDINA MULCH & STONE, LLC. 37508.9 PWD015FROW	2020	PO9A08644016	01	15F	FERNANDINA MULCH & STONE, LLC.	30062.88 PWML15F630CT	630-CITY TREE PLANTING PROG
PO9AD8644018 0.1 15F FERNANDINA MULCH & STONE, LLC. 23387.76 PWML15F630CT PO9AD8644019 0.1 15F FERNANDINA MULCH & STONE, LLC. 65366.4 PWML15F630CT PO9AD8644020 0.1 15F FERNANDINA MULCH & STONE, LLC. 26905.2 PWML15F630CT PO9AD8644022 0.1 15F FERNANDINA MULCH & STONE, LLC. 26905.2 PWML15F630CT PO9AD8644022 0.1 15F FERNANDINA MULCH & STONE, LLC. 238217.2 PWML15F630CT PO9AD8644024 0.1 15F FERNANDINA MULCH & STONE, LLC. 238517.2 PWMD15F630CT PO9AD8644026 0.1 15F FERNANDINA MULCH & STONE, LLC. 147562.8 PWD015FROW PO9AD8644026 0.1 15F FERNANDINA MULCH & STONE, LLC. 33679.2 PWD015FROW PO9AD8644026 0.1 15F FERNANDINA MULCH & STONE, LLC. 37562.8 PWD015FROW PO9AD8644027 0.1 15F FERNANDINA MULCH & STONE, LLC. 37562.8 PWD015FROW PO9AD8644027 0.1 15F FERNANDINA MULCH & STONE, LLC. 37562.8 PWD015FROW	2020	PO9A08644017	10	15F	FERNANDINA MULCH & STONE, LLC.	19076.64 PWML15F630CT	630-CITY TREE PLANTING PROG
PO9AD8644019 0.1 15F FERNANDINA MULCH & STONE, LLC. 65366.4 PWML15F630CT PO9AD8644020 0.1 15F FERNANDINA MULCH & STONE, LLC. 81048 PWML15F630CT PO9AD8644021 0.1 15F FERNANDINA MULCH & STONE, LLC. 26905.2 PWML15F630CT PO9AD8644022 0.1 15F FERNANDINA MULCH & STONE, LLC. 288517.2 PWML15F630CT PO9AD8644024 0.1 15F FERNANDINA MULCH & STONE, LLC. 147652.8 PWOD15F1TPP PO9AD8644025 0.1 15F FERNANDINA MULCH & STONE, LLC. 15118.8 PWOD15FROW PO9AD8644026 0.1 15F FERNANDINA MULCH & STONE, LLC. 39679.2 PWD15FROW PO9AD8644027 0.1 15F FERNANDINA MULCH & STONE, LLC. 39679.2 PWDD15FROW PO9AD8644027 0.1 15F FERNANDINA MULCH & STONE, LLC. 39679.2 PWDD15FROW	2020	PO9A08544018	10	15F	FERNANDINA MULCH & STONE, 1LC.	23387.76 PWML15F630CT	630-CITY TREE PLANTING PROG
PO9AD8644020 0.1 15F FERNANDINA MULCH & STONE, LLC. 81048 PWMALISFG30CT PO9AD8644021 0.1 15F FERNANDINA MULCH & STONE, LLC. 26905.2 PWMALISFG30CT PO9AD8644022 0.1 15F FERNANDINA MULCH & STONE, LLC. 258517.2 PWMALISFG30CT PO9AD8644024 0.1 15F FERNANDINA MULCH & STONE, LLC. 157652.8 PWOD15FTTPP PO9AD8644025 0.1 15F FERNANDINA MULCH & STONE, LLC. 15118.8 PWOD15FROW PO9AD8644026 0.1 15F FERNANDINA MULCH & STONE, LLC. 33679.2 PWOD15FROW PO9AD8644027 0.1 15F FERNANDINA MULCH & STONE, LLC. 37938 PWOD15FROW	2020	PO9A08644019	01	15F	FERNANDINA MULCH & STONE, 1LC.	65366.4 PWML15F630CT	630-CITY TREE PLANTING PROG
PO9AD8644021 01 15F FERNANDINA MULCH & STONE, LLC. 26905.2 PWML15F630CT PO9AD8644022 01 15F FERNANDINA MULCH & STONE, LLC. 38024.4 PWML15F630CT PO9AD8644024 01 15F FERNANDINA MULCH & STONE, LLC. 258517.2 PWML15F630CT PO9AD8644024 01 15F FERNANDINA MULCH & STONE, LLC. 1518.8 PW0D15FR0W PO9AD8644025 01 15F FERNANDINA MULCH & STONE, LLC. 33679.2 PW0D15FR0W PO9AD8644027 01 15F FERNANDINA MULCH & STONE, LLC. 37388 PW0D15FR0W	2020	PO9A08644020	01	15F	FERNANDINA MULCH & STONE, LLC.	81048 PWML15F630CT	630-CITY TREE PLANTING PROG
PO9AD8644022 01 15F FERNANDINA MULCH & STONE, LLC. 38024.A PWML15F630CT PO9AD8644023 01 15F FERNANDINA MULCH & STONE, LLC. 258517.2 PWML15F630CT PO9AD8644024 01 15F FERNANDINA MULCH & STONE, LLC. 15118.B PWOD15FROW PO9AD8644025 01 15F FERNANDINA MULCH & STONE, LLC. 33679.2 PWOD15FROW PO9AD8644027 01 15F FERNANDINA MULCH & STONE, LLC. 37398 PWOD15FROW	2020	PO9A08644021	01	15F	FERNANDINA MULCH & STONE, LLC.	26905,2 PWML15F630CT	630-CITY TREE PLANTING PROG
PO9AD8644023 01 15F FERNANDINA MULCH & STONE, LLC. 258517.2 PWML15F630CT PO9AD8644024 01 15F FERNANDINA MULCH & STONE, LLC. 147562.8 PW0D15FR0W PO9AD8644025 01 15F FERNANDINA MULCH & STONE, LLC. 33679.2 PW0D15FR0W PO9AD8644027 01 15F FERNANDINA MULCH & STONE, LLC. 37398 PW0D15FR0W PO9AD8644027 01 15F FERNANDINA MULCH & STONE, LLC. 37398 PW0D15FR0W	2020	PO9A08644022	01	15F	FERNANDINA MULCH & STONE, LLC.	38024.4 PWML15F630CT	630-CITY TREE PLANTING PROG
PO9AD8644024 01 15F FERNANDINA MULCH & STONE, LLC. 147562.8 PWOD15FLTTPP PO9AD8644025 01 15F FERNANDINA MULCH & STONE, LLC. 33679.2 PWOD15FROW PO9AD8644027 01 15F FERNANDINA MULCH & STONE, LLC. 97388 PWOD15FROW PO9AD8644027 01 15F FERNANDINA MULCH & STONE, LLC. 97388 PWOD15FROW	2020	PO9A08644023	01	15F	FERNANDINA MULCH & STONE, LLC.	258517.2 PWML15F630CT	630-CITY TREE PLANTING PROG
PO9AQ8644Q25 01 15F FERNANDINA MULCH & STONE, LLC. 15118.8 PWOD15FROW PO9AQ8644Q26 01 15F FERNANDINA MULCH & STONE, LLC. 33679.2 PWOD15FROW PO9AQ8644Q27 01 15F FERNANDINA MULCH & STONE, LLC. 97398 PWOD15FROW 4,140,012.23	2020	PO9A08644024	10	15F	FERNANDINA MULCH & STONE, LLC.	147562.8 PWOD15FLTTPP	LEVEL 2 TREE PLANTING PROGRAM
PO9A08644026 01 15F FERNANDINA MULCH & STONE, LLC. 33679.2 PWOD15FROW PO9A08644027 01 15F FERNANDINA MULCH & STONE, LLC. 97338 PWOD15FROW 4,140,012.23	2020	PO9A08644025	01	15F	FERNANDINA MULCH & STONE, LLC.	15118.8 PWOD15FROW	COUNTY-WIDE TREE PROG-RIGHT OF WAY
PO9A08644027 01 15F FERNANDINA MULCH & STONE, LLC. 97388 PWOD15FROW 4,140,012.23	2020	PO9A08644026	01	15F	FERNANDINA MULCH & STONE, LLC.	33679.2 PWOD15FROW	COUNTY-WIDE TREE PROG-RIGHT OF WAY
4,140,012.23	2020	PO9A08644027	01	15F	FERNANDINA MULCH & STONE, LLC.	97398 PWOD15FROW	COUNTY-WIDE TREE PROG-RIGHT OF WAY
					'	4,140,012.23	

CITY OF JACKSONVILLE TREE PLANTING PROJECTS - ACTIVE

v of Jacksonville Tree Project Maps	Visit jaxtreemitigation.coj.net - Tree Fund City Projects for links to legislation and planting details	Estimated Actual Cost Anticipated Actual Start Completion Completion Status Cost Date Date Date	906 522,057,00 \$20,176.85 8/20/2018 8/20/2018 9/17/2018 10/18/2018 Complete - Davey 1/yr	\$62,540.03 \$62,540.03 \$62,540.03 Phase 1 Phase 1 Phase 2 Phase 3 Phase	Pe \$18,364,21 \$18,364.21 4/20/2018 6/1/2018 8/8/201 10/18/2018 Complete - Davey 1/m	9e \$85,366.23 \$73,813.92 5/11/2018 5/11/2018 8/20/2018 10/18/2018 Complete - Devey 1/m	96 594,283.36 594,283.36 11/15/2018 2/20/2019 3/14/2019 3/14/2019 Complete - Davey 2/yr	986 \$31,232.60 \$31,232.60 7/19/2018 7/19/2018 8/20/2018 12/20/2018 Complete - Davey 1/yr	98 S26,435,84 \$26,435.84 10/12/2018 10/15/2018 10/26/2018 12/20/2018 Complete - Devey 1/yr	Pe 531,265.81 \$31,265.81 9/12/2018 9/12/2018 10/2/2018 12/20/2018 Complete - Devey 1/yr	pe \$166,045.00 \$45,846.43 3/25/2019 3/25/2019 4/14/2019 4/14/2019 2/yr	Pe 5278,872.00 \$81,922.79 3/25/2019 4/14/2019 6/25/2019 6/25/2019 Complete - Liberty	\$409,341.42	Pe 5781,748.00 \$781,748.00 4/20/2019 5/1/2019 Inspection	
Visit https://pg-cloud.com/JacksonvilleFL/ for City of Jacksonville Tree Project Maps	net - Tree Fund City Projects for links to le	Division/Project Manager Cost	Public Works - Mowing and Landscape \$22,05: Richard Leon/Fred Pope	Public Works - Mowing and Landscape Richard Leon/ Kathleen McGovern	Public Works - Mowing and Landscape Richard Leon/ Rathleen McGovern	Public Works - Mowing and Landscape S85,364 Richard Leon/ Kathleen McGovern	Public Worls - Mowing and Landscape 594,28: Dave McDaniel/Kathleen McGovern	Public Worls - Mowing and Landscape \$31,23: Richard Leon/Kathleen McGovern	PubMc Works - Mowing and Landscape 526,439 Dave McDaniel/Kathieen McGovern	Public Works - Mowing and Landscape Dave McDanlel/Rathleen McGovern	Public Works - Mowing and Landscape \$166,04 Richard Leon/Kathleen McGovern	Public Works - Mowing and Landscape 5278,87 Richard Leon/ Kathleen McGovern	Planning and Development \$409,34 Jeff Lucovsky	Public Works - Mowing and Landscape 5781,74 Richard Leon/ Kathleen McGovern	Public Morte. Moudes and tanderane
Vicit https://ng-cloud	axtreemitigation.coj	Project or Ordinance Number	¥	2018-0007-E RICH	2018-0043-E Rich	Z018-0159-E Public	2018-0190-E Dave	2018-0273-E Rich	2018-0307-E Public	2018-0369-E Dave	2018-0791-E Public	2018-0792-E Public	2019-0178-E	2019-0044-E Rich:	
	Visit ja	Project Scope	Tree removal and Planting on N. Main St. between 1st. St. and 7th St.	Manted on two medians on Harts Rd. Foun Ave. (Phase 1) Manted as replacements in Downtown ww., 2 on Adam St. W, 1 on Forsyth St. [Phase 2] Includes removal of existing Date Includes removal of existing Date retter planting boses. Introduced by xriation from Tree Fund 15F.	e Š	King St. from College St to Park St., replacement planting on nine medians and sidewalk cut-outs. Introduced by CM Love. Appropriation requested from 15F.	ay Plantings on two adjacent sites at the no of Patton Rd. and Beach Blvd., (no removals) ritial right of way plantings. Introduced by CM an and through citizen request. Appropriation from 15F (\$32,302.87) and 15N (\$62,080.49)	Tree Planting in City ROW on residential streets in Avondale replace dead/storm damaged trees. Introduced by CM Love. Appropriation requested from 15F.	Tree Planting in City ROW tree planting (no removals) on Lenox Ave. from Shen Ave to Cassat Ave. Introduced by CM Dennis, Approviation requested from 15F	Tree Planting in City ROW and medians, Introduced by CM Gaffney	Tree Planting in City ROW tree planting along new traffwalk and supplementing existing medians. [65 trees and MOT] Introduced by CM Schellenberg, Appropriation requested from 15N and 15F	Tree Planting in City ROW on residential streets and businesses in Springfield for tree planting requests and to replace dead/storm damaged trees; [146 trees] introduced by CM Gaffiney. Appropriation requested from 155.	Tree Planting of 142 trees in City ROW along Monertel Rd. as park of Monertel Rd. Beautification Project from 33rd. St. to 45th. St.; Introduced by CM Newby	Tree Planting in City ROW on residential streets and businesses in District 14 for tree planting requests and replacement dead/storm damaged trees. (364 trees) fift for the CM Love. Appropriation requested from 156.	Tree Planting in Yancey Park, Pritchard Rd. Median,
		Project Title	Main Street	Harts Rd & Dunn Ave. Medians and Streetscape in Downtown Jacksonville	Old St. Augustine Rd Medians	King Street	Patton Rd/Beach BlvdSouthside	Avordale Neighborhood - Tree Planting Plan	Lenox Ave. Tree Planting	Medians and Right of Way	Mandarin Rd. Tree Planting	Springfield Neighborhood Tree Planting - SPAR collaboration	Moncrief Rd. Tree Planting	RAP ReLeaf Neighborhood Tree Planting - RAP collaboration	
		8	7	-	9	41	4	14	4	7	9	7	80	14	

CITY OF JACKSONVILLE LEVEL 2 TREE PLANTING PROJECTS

Visit https://pg-cloud.com/JacksonvilleFL/ for City of Jacksonville Tree Project Maps Visit jaxtreemitigation.coj.net - Tree Fund City Projects for links to legislation and planting details

Appropriation	۵	Liberty 2/yr	0 Liberty 3/mos	12 Davey -1/yr	8 Davey -1/yr	10 Liberty 3/mos		Davey -1/yr		Liberty 3/mos		Liberty 2/yr	Liberty 2/yr	Davey -1/yr	
Obligated	\$124,202.62		\$21,472.80	\$247,749.52	\$20,414.48	\$30,949.40								:	:
Appropriation	\$124,202.62	\$120,371.14	\$21,472.80	\$247,749.52	\$20,414.48	\$30,949.40		\$117,483.97	\$107,316.52	\$147,562.80		\$38,312.00	\$41,350.50	\$284,900.07	
Status	Complete	Tree Commission	Complete	Punchlist/Complete	Complete	Complete	In Development (Approx. \$30,000)	Scheduling	Scheduling	Complete	In Development (Approx. \$150,000)	Tree Commission	MBRC	MBRC	In Development
Project Scope	54 trees requested within Kensington Lakes city right of ways along Kensington Gardens Bivd. and Kensington Lakes Or to replace trees lost due to storm damage/disease; may include removals. Planting Plan pending.	50+ trees requested as Cathedral District (CD?) tree planting, may include removal of damaged/diseased trees. City right of way tree plantings within general proximity but not limited to State 5t to Catherine 5t, to Main 5t, to Adams 5t; site evaluation scheduled	22 trees requested in Tree Hill amphitheater parking area; site plan complete; no removals required; ready for review pending cost estimate per new countywide tree planting contract.	302 Trees requested in city right of ways within District 5, includes removal of damaged/diseased trees; site evaluation scheduled	10 Trees requested to provide shade for existing play area/field at Sheffield Elementary School; site visit complete - pending design and review.	S-Line Biodiversity Corridor Installation of 25 trees throughout the S-Line Trail Biodiversity Tree Planting Corridor. This will offer additional tree canopy and shade to the trail.	Installation of 25 trees to provide soundwall buffer on Andover Place in Mandarin. This will offer additional tree canopy, sound buffer and screening.		Installation of 40 tree in city right of ways to increase tree canopy as well screening and buffer from adjacent highway.	installation of 156 trees in city golf course park to increase tree canopy, create screening, and attract wildlife.	Installation of 40 trees in city right of ways and medians to provide additional tree canopy, sound buffer and screening.	8 Trees to be installed around renovated fountain at building entrance	18 Trees in right of ways on Ionia St. and Jessie St.	119 Trees in right of ways and medians on Baymeadows East and Fort Family Regional Park	75 Trees in right of ways around and within Willowbranch Park
Requesting Entity	Kensington Association HOA Director	Cathedral District Tree Planting	Executive Director, Tree Hill Nature Center	San Marco Preservation Society and Greenscape, San Marco Tree Planting	Sheffield Elementary School PTA President	S-Line Biodiversity Corridor Tree Planting	Andover Place Soundwall Screening	Canopy Place Tree Planting	Sunrise Ridge	Jacksonville Beach Golf Park	Cobblestone Homeowners Association	Yates Building - Cultural Council of Greater Jacksonville	City Cemetery - citizen request	Baymeadows East Association Tree Planting	Love Grove/Willowbranch

Tree Commission Appropriation Status Report

Attachment C

1/21/2020

	630-CITY	Remove & Replace	Level 2
Amount of Appropriation	\$1,800,000.00	\$2,000,000.00	\$1,000,000.00
			k
Amount Paid Invoices	\$1,045,921.00	\$49,762.00	\$62,564.00
Amount Encumbered	\$681,483.00	\$368,709.00	\$647,272.00
Balance for Utilization	\$72,596.00	\$1,581,530.00	\$290,164.00



ONE CITY. ONE JACKSONVILLE

Cathedral District Tree Planting

Description:

The Cathedral District-Jax, Incorporated submitted an application to suggest a Level 2 Tree Planting project in the City of Jacksonville District 7. This district consists of thirty-six blocks located downtown; trees will be planted within city right-of-ways in this area. It is of interest to plant trees in right-of-way in the district because it is a developing area with \$42 million in private investment and 303 apartments under construction. The locations were walked with the requesting entity, mapped and reviewed. Proposed trees in the right-of-way of this district include 54 new trees with five different tree varieties and species will be selected based on existing infrastructure and utilities. There are no removals currently planned for this project. These trees will be contracted under a two year warranty; contractor will be responsible to maintain the health, growth and vitality for one complete year following installation of these 54 trees. Please visit https://pg-

cloud.com/JacksonvilleFL/?scenario=Cathedral-District-1 for project viewing.

LEVEL 2 COMMUNITY ORGANIZATION TREE PLANTING PROGRAM

The form below provides individual citizens and organizations with the opportunity to suggest a location for a tree planting project within Duval County that proposes to use funds from the City of Jacksonville Tree Protection and Related Expenses Trust Fund. If a citizen or organization is interested in suggesting a planting location for the City to implement, then use this form.

Requirements to utilize this program:

- 1. The location of the proposed planting must be:
 - a. In Duval County; and
 - b. On public property, such as a road right-of-way; a local, state or national park; Duval County School Board property, etc.
- The number of trees requested may not exceed 200.

Complete the following information below:

- 1. Name/title of project: Cathedral District
- 2. Legal name of organization/citizen making suggestion:

Cathedral District-Jax, Inc.

3. Organization or citizen mailing address:

4446-1A Hendricks Ave # 389, 32207

- 4. Contact phone number: 904-536-8022 Contact e-mail: Ginny@cathedradistrict-jax.or
- Location/address of planting project:

Cathedral District boundaries: State St, Adams St, Hogans Creek & Main St.; 36 blocks

- 6. Has project information been shared with the Council Member of the district? No
- 7. Rationale for project (include information about the public benefit of the project):

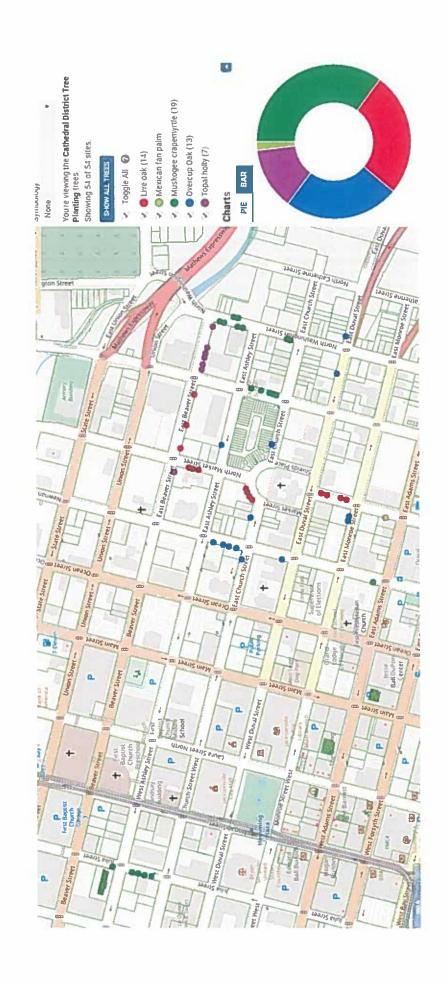
CD-J is dedicated to redevelopment of the District with a focus on building residential units; we are creating a sense of place; this is fostered thru a leafy green neighborhood.

8. Description of project:


We are interested in planting as many trees in right-of-way as possible; underground utilities in downtown make this difficult but not impossible. In 2019 the Cathedral District has 303 apartments and \$42MM in private investment announced or under construction.

If a citizen/organization is interested in proposing a project that they want to administer and implement, a more comprehensive application (Level 3) can be found at the following link: http://www.coj.net/departments/public-works/tree-commission.

CATHEDRAL DISTRICT TREE PLANTING - LEVEL 2



https://pg-cloud.com/JacksonvilleFL/?scenario=Cathedral-District-



https://pg-cloud.com/JacksonvilleFL/?scenario=Cathedral-District-Satellite1



January 10, 2020

Re: Cathedral District Tree Planting

Per bid CP-0165-19, Liberty Landscape Supply proposes the following to include all labor, materials, equipment, taxes, delivery, installation, 2-year warranty, insurance, etc.:

ITEM	QUANTITY	PRICE/UNIT	TOTAL
Lagestroemia Indica (Crape Myrtle) 3"C, STD, 12'Ht, 6'Spd, 65G or 36"B&B	19	\$1,944.00	\$36,936.00
Quercus Virginiana (Live Oak) 3"C, 12' Ht., 6' Spd., 65G or 36"B&B	14	\$2,106.00	\$29,484.00
Quercus Lyrata (Overcup Oak) 3"C, 12' Ht., 6' Spd., 65G or 36"B&B	13	\$1,782.00	\$23,166.00
llex Attenuata (Eagleston Holly) 3"C, 12' Ht., 6' Spd., 65G or 36"B&B	7	\$2,025.00	\$14,175.00
Washingtonia Robusta (Washington Palm) 16' CT	1	\$2,268.00	\$2,268.00
MOT 7 days	1		\$3,656.57
10% Contingency	1		\$10,685.57
TOTAL			\$120,371.14

Respectfully,

Mike Zaffaroni, Owner Liberty Landscape Supply 13385 N Main St

Jacksonville, FL 32218

Level 2 - Community Organization Tree Planting Program Staff Checklist

Total number of trees to be installed

O

Project Title:

CATHEDRAL DISTRICT TREE

Project is to be planted on Public Land

Z Project is located in Duval County

	Artistry	Complete
		7
N	The number and placement of trees is appropriate.	7
6	Trees being planted are approved pursuant to the 'Tree Commission Approved Tree Planting List.'	7
4	Shade Treas are preferred; if non-shade trees are proposed, the use is appropriated/acceptable.	7
רט	Less than 25% of the total species of trees being planted are palms.	7
9	The planting will not interfere with utilities or sight line requirements.	/
7	The project does not include incidental landscaping. If so, the applicant must justify the reason for its inclusion.	7
ω	Construction required? Yes No 📝 If yes, are costs reasonable?	
6	Irrigation installed? Yes 🔲 No 💌 If yes, are costs reasonable?	
9	The cost of the species of trees selected do not outweigh the benefits of the trees.	/
=	Low maintenance plants are utilized.	7
12	Location of plant material and irrigation (if applicable) has minimum adverse impact over time on infrastructure such as walks and roads.	

	Activity	Complete
5	Species of trees being planted are beneficial to the City's tree canopy.	>
4	The project provides unique benefit to the neighborhood, Council District, or City.	1
15.	The project has been reviewed with and meets the needs of the requesting entity.	7
16	The Councilmember has been notilied of the project.	7
20	COMMENTS:	



Yates Building Tree Planting

Description:

This is a Level 2 request for a tree planting (8 trees in total) in front of the Yates Building at 231 E. Forsyth St in District 7. The requesting entity is the Cultural Council of Greater Jacksonville. The fountain in front of the building has undergone recent renovation, and new plantings are requested to beautify the building and fountain, as well as to replace the older plantings which have since died out after many years. Magnolias (2) will be placed in the round planters, where space is ample and root barriers will be installed to protect the structure of the building. A specific cultivar was selected for the propensity to stay narrower than the straight Southern Magnolia species. Ribbon Palms (6) will flank either side of the fountain, where space is more limited. Cost proposal is based on the Countywide Tree Planting Contract's 2-year warranty option; trees in an urban environment often experience more stress due to heat, therefore the more extensive warranty was selected. There are utilities onsite that will require hand-digging for excavation of existing stumps, removal of soil and replanting. The site is in a prominent location downtown, and will require traffic control during planting. For a short period of time, the parking spaces will be unavailable in front of the building - meters will be marked accordingly. The plantings will be installed on a weekend in order to reduce disruption of the flow of pedestrians into and out of the building.

LEVEL 2 COMMUNITY ORGANIZATION TREE PLANTING PROGRAM

The form below provides individual citizens and organizations with the opportunity to suggest a location for a tree planting project within Duval County that proposes to use funds from the City of Jacksonville Tree Protection and Related Expenses Trust Fund. If a citizen or organization is interested in suggesting a planting location for the City to implement, then use this form.

Requirements to utilize this program:

- 1. The location of the proposed planting must be:
 - a. In Duval County; and VATES BUILDING 231 E. FORSYTH STREET
 - b. On public property, such as a road right-of-way; a local, state or national park; Duval County School Board property, etc.
- 2. The number of trees requested may not exceed 200. (

Complete the following information below:

- 1. Name/title of project: YATES BUILDING
- 2. Legal name of organization/citizen making suggestion:
 CULTURAL COUNCIL OF GREARER JAKKSONVILLE.
 PUBLIC ART PROGRAM
- 3. Organization or citizen mailing address:

300 WATER STREET, SUITE 201, JAX, FL 32202

- 4. Contact phone number: 904.358.3600, x4.13

 Contact e-mail: RONIQUE @ CULTURAL COUNCIL. DR.6
- 5. Location/address of planting project:
 231 E. FORSYTH STREET, JAY. PL 32202
- 6. Has project information been shared with the Council Member of the district? No. Requeste By Jerry Houland Jun Overton Cot Building.
 7. Rationale for project (include information about the public benefit of the project):

7. Rationale for project (include information about the public benefit of the project):

The two elected officials: Howard WELTON State - that trees were at the YATES BUILDING Refore: were never replaced. The newly re-tiled fourtain with new palm trees is a fixed fourtain will bring new life to the Yated Buildy

8. Description of project:

SEE ABOVE

If a citizen/organization is interested in proposing a project that they want to administer and implement, a more comprehensive application (Level 3) can be found at the following link: http://www.coj.net/departments/public-works/tree-commission.





December 9, 2019

Re: Yates Building


In accordance with bid # CP-0165-19, Liberty Landscape Supply proposes the following to include all labor, materials, equipment, taxes, delivery, installation, **2-year warranty**, insurance, etc.:


ITEM	QUANTITY	PRICE/UNIT(NON-IRR)	TOTAL
Southern Magnolia, 6" Cal, 16' Ht, 8' Spd, 300G or 52" B&B	2	\$4,455.00	\$8,910.00
Ribbon Palm, 18' CT	6	\$3,240.00	\$19,440.00
Palm Removal Moderate trunk 14'-20'	1	\$600.00	\$600.00
Remove 2 Palm Stumps, including root ball, &dispose 1-8'CT	2	\$400.00	\$800.00
Excavate & remove unsuitable soil & replace with soil mix	25	\$100.00	\$2,500.00
MOT- close one lane of traffic	1	\$3,862.00	\$3,862.00
Installation of root barrier (approx 100' @ 24" depth)	100	\$22.00	\$2,200.00
TOTAL	137		\$38,312.00

Respectfully

Mike Zaffaroni, Owner
Liberty Landscape Supply
13385 N Main St

Jacksonville, FL 32218





Level 2 - Community Organization Tree Planting Program Staff Checklist

otal number of trees to be removed

lates Bldg Tree Planting

Project is to be planted on Public Land

	Activity	Complete
	The species of trees are appropriately located.	7
N	The number and placement of trees is appropriate.	7
ო	Trees being planted are approved pursuant to the 'Tree Commission Approved Tree Planting List.'	>
4	Shade Trees are preferred; if non-shade trees are proposed, the use is appropriated/acceptable. Limited Space: palms selected for proximity to blay.	\
ľ	Less than 25% of the total species of trees being planted are palms. Palms whilized clue to limited space between bloky, and fountain arec	
9	The planting will not interfere with utilities or sight line requirements.	7
	The project does not include incidental landscaping. If so, the applicant must justify the reason for its inclusion.	1
œ	Construction required? Yes 🔳 No 🔃 If yes, are costs reasonable?	
တ	Irrigation installed? Yes No 🗾 Il yes, are costs reasonable?	
10	The cost of the species of trees selected do not outweigh the benefits of the trees.	/
÷	Low maintenance plants are utilized.	>
12	Location of plant material and irrigation (if applicable) has minimum adverse impact over lime on infrastructure such as walks and roads. Voot barrier will be utilized along foundation to wini mize in pacts of vout growth	>

	Activity	Complete
	Species of trees being planted are beneficial to the City's tree canopy.	
<u></u>	Magnolias yes, norms selbeted due to spacing restrictions	
	The project provides unique benefit to the neighborhood, Council District, or City.	\
14		>
	The project has been reviewed with and meets the needs of the requesting entity.	\
5		>
	The Councilmember has been notified of the project.	\
16)

COMMENTS:	
See Perspective to overall design concept and 5	and satellite view for
Sile constraints.	1

				APPROVED TREE PLANTING	TREE COMMISSION VED TREE PLANTIN	MISSION PL ANTIN	G LIST					
Tree	Right of Way	Parks	DCPS ¹⁴	Height/Spread	Plan Canopy Diameter	*Foilage	³ Light Required	*Soil Drainage	⁵ Drought Tolerance	*Growth Rate	Soil Tolerance (pH)	^{ta} lFAS FL Friendly
SMALL TREES												
American Hombeam Carpinus caroliniana	>	٨		30-35/ 25/30	50,	DECID	FS/PS	αw	HIGH	SLOW	(4.2-7.6)	٨
Ashe Magnolia Magnolia macrophylla ssp. asher		٨		50,	50.	DECID	PSH, SH	wo	MOD	MOD	(4.8-7.5)	
Eastern Redbud Cercis canadensis	>	>		15-30/ 15-25	50,	DECID	FS, PSH	OM.	HIGH	RAPID	(4.2-7.6)	*
Flatwoods Plum Prunus umbellata	\	À		12 – 20'	20,	DECID	FS,PSH	WD	MOD	MOD	(4.8-7.5)	>
Crape Myrtle Lagestroemia Indica var Natchez, Muskogee, or Tuskegeee), Standard or Multi- trunk	>	>-	>	15-20/ 15-25′	18'	DECID	FS	WD	нісн	MOD	(5.0-7.5)	>
Hawthorn Cralaegus spp.		>	>	25'	25.	DECID	FS,PSH	QW	HIGH	МОБ	(4.8-7.5)	*
Fringe Tree Chionanthus virginicus	>	>		12-201/ 10-15	10.	DECID	FS, PSH, SH	QW	MOD	SLOW	(6.0-6.5)	*
Little Gem Magnolia Magnolia grandiflora 'Little Gem'	>	>		25-35/ 8-10'	15'	E'GRN	FS, PSH, SH	AW, WD	MOD	SLOW	(4.5-5.0) tolerant to 7.5	>
Yaupon Holly Ilex vomitoria	*	*	٨	15-25/ 15-20'	15'	EGRN	FS, PSH, SH	AW, WD	HIGH	SLOW	(4.5-82)	>
Wax-Leaf Ligustrum Ligustrum japonicum	>	>	٨	8-12'/ 15-25'	12.	E'GRN	FS, PSH	QW	MOD	MOD	(5.5-7.5)	>
Wax Myrtle Myrtca certifera	>	>	٨	15-25/ 20-25	20,	E'GRN	FS, PSH, SH	w,wp	HIGH	RAPID	(5.5.7.0) tolerant to 8.2	
Walters Vibumum Vibumum obovatum	>	>		8-2576-12	10,	SEMI- E'GRN	FS, SH	w.ow	HIGH	MOD	(5.0-7.5)	>
MEDIUM TREES												
Athena Elm Ulmus parvifolia 'Emer I	\	*		457 50'	30,	DECID	FS	OW, WD	MOD	MOD	(4.8-7.5)	
Bosque Elm Ulmus parvifolia 'Bosque	>	٨		457 50	30,	DECID	FS	OW, WD	MOD	MOD	(4 8-7 5)	
Tz Drake Elm Ulmus parvifolia 'Drake'	>	Å		35-407 35-50	30.	DECID	FS, PSH	OW, WD	МОБ	МОБ	(4.8-7.5)	:
Dahoon Holly llex cassine	>	*	>	20-307 8-12	15'	E/GRN	FS, PSH	w, ow	MOD	SLOW	(3.5-6.5)	>
Eagleston Holly lex attenuata 'Eagleston'	>	*	٨	30-457 15-25	20.	E'GRN	FS, PSH	WD	МОБ	MOD	(4.0-6.0) tolerant to 7.5	
Japanese Blueberry Tree Elaeocarpus decipiens	*	٨		407 40	20.	E'GRN	FS, PSH	WD	МОБ	МОБ	(4.0-6.0) tolerant to 7.5	>
Loquat Eriobotrya japonica		>		20 - 30.	30,	DECID	FS, PSH	WD	MOD	SLOW	(4 8-7.5)	>
East Palatka Holly Ilex attenuata 'East Palatka'	>	>	٨	30-45/ 15-25'	50.	E'GRN	FS, PSH	WD	MOD	MOD	(4.0-6.0) tolerant to 7.5	>
Sand Pine Pinus clausa		٨		25 – 40'	15 – 25'	E'GRN	FS, PSH	WD	HIGH	SLOW	(4 8-7 5)	>
Sweetbay Magnolia Magnolia virginiana	>	>		40 - 50'	40.	DECID	FS,PSH	ow, wo	MOD	MOD	(4.8-7.5)	>-

October 2018
City of Jacksonville, Florida

	¹³ FAS FL Friendly
	Soti Tolerance (pH)
	*Growth Rate
	⁵ Drought Tolerance
	⁴ Soil Drainage
S LIST	³ Light Required
TREE COMMISSION VED TREE PLANTIN	² Foltage
E COMM	Plan Canopy Diameter
APPROVED TREE PLANTING LIST	Height/Spread
	DCPS14
	Parks
	Right of Way
	Tree

>	>		30-407 20-30	.02	EGRN	FS, PSH	OW	HIGH	SLOW	(5.5-7.5) tolerant to 8.0	>
>	>		30 40'	25 – 30'	DECID	FS, PSH, SH	WD	MOD	MOD	(3.5-6.5)	>
>	>	>	40-507 25-35	20,	DECID	FS, PSH	w, ow	TOW	RAPID	(4.0-6.5) tolerant to <4.0	>
>	>		40-507 30-40	30,	DECID	FS, PSH	OW, WD	LOW	MOD	(5.0-7.0) tolerant to 8.0	٨
>	*	:	757 60'	30,	DECID	FS	OW, WD	MOD	MOD	(4.8-7.5)	
>	*	>	60-807 25-30	25	DECID	FS, PSH	W. OW. WD	MOD	RAPID	(4.0 to 6.0) tolerant to 7.5	>
	>		50 - 60'	35,	DECID	FS, PSH	OW	MOD	SLOW	(4.8-7.5)	>
>_	>		757 25-30'	30.	DECID	FS, PSH, SH	w, ow, wp	HIGH	SLOW	(6.0-7.0)	>
	>	>	60'/40-60'	35'	DECID	FS, PSH	w, ow, wp	MOD	RAPID	(4.5-6.0)	ļ
>	>	>	60-807 60-120	.09	EGRN	FS, PSH	OW, WD	HIGH	MOD	(4.5-6.5) tolerant to 8.0	>
>	>	>	60-70/ 30-50'	35	DECID	FS, PSH	w, ow, wp	TOW	MOD	(4.5-6.0)	>
>	>	>	35-507 30-50	35	DECID	FS, PSH	w, ow, wp	NOT	MOD	(4.5-6.0)	>
>	>	>	60'/40-60'	35'	DECID	FS, PSH	w, ow, wp	MOD	RAPID	(4.5-6.0)	
>	>	>	60-807 35-50	35,	DECID	FS	OW.WD	LOW	MOD	(4,5-5,5)	>
>	>	>	80'/50-60'	35,	DECID	FS, PSH	w, ow, wp	нівн	RAPID	(4.5-5.5)	>
	>		30 - 60,	30,	DECID	FS, PSH	WD	MOD	SLOW	(3,5-6.5)	
>	>	\	60-75/25-35	30.	DECID	PSH	W, OW	NOT	MOD	(5.4-7.1)	>
	*		70,	20,	E'GRN	FS,PSH	w, ow, wp	MOD	MOD	(4.8-7.5)	>
>	\		30-40'/ 20-30'	20,	E'GRN	FS, PSH	WD	HIGH	SLOW	(5.5-7.5) tolerant to 8.0	>
	>		60-807 30-40	20,	E'GRN	FS, PSH	OW, WD	HIGH	RAPID	(4.5-7.0)	>
>	>		60-807 30-40	20,	E'GRN	FS	QW	HIGH	MOD	(4.5-7.0)	\
>	>		30-1007 20-40'	30,	E'GRN	FS, PSH	OW, WD	MOD	MOD	(5.5-6.5) tolerant to 7.5	>
>	>	>	60-757 35-50	30,	DECID	FS, PSH	W, OW	LOW	MOD	(4.5-7.0) tolerant to 7.5	>

October 2018 City of Jacksonville, Florida 4

October 2018

City of Jacksonville, Florida

				APPROVED TREE PLANTING LIST	TREE COMMISSION VED TREE PLANTIN	MISSION	3 LIST					
Tree	Right of Way	Parks	DCPS14	Height/Spread	Plan Canopy Diameter	*Foilage	³ Light Required	4 Soil Drainage	⁵ Drought Tolerance	*Growth Rate	Soil Tolerance (pH)	SIFAS FL Friendly
Sycamore Platanus occidentalis	>	>	P.TV	75-907 50-70	30,	DECID	FS	W, OW, WD	MOD	RAPID	(4.9- 6.5),tolerant up to 8.0	>
Tulip Poplar Linodendron tulipitera	>	>		80-1007 30-50	30.	DECID	FS,PSH	ow, wp	MOD	RAPID	(4.5-6.5) tolerant up to 7.5	>-
"Weeping Willow Salix babylonica or alba		>	,	45-70'/4 5-70'	30;	DECID	FS,PSH	OW, WD	МОБ	RAPID	(4.5-7.5)	
PALMS												
Washington Palm Washingtonia robusta	>	*		60-1007 10-15	12.	EGRN	FS, PSH	ow, wo	HIGH	RAPID	(5.5-7.5) tolerant up to 8.0	>
Cabbage Palm Sabal palmetto	>	٨	٨	40-507 10-12"	10,	E'GRN	FS	OW, WD	HIGH	MOD	(6.0-6.8) tolerant up to 6.0	>
Ribbon Palm Livistona decipiens	>	>		30-507 18-25	15,	E'GRN	FS	QW	HIGH	MOD	(5.5-7.5)	

	"IFAS FL Friendly
	Soll Tolerance (pH)
	*Growth Rate
	⁵ Drought Tolerance
	⁴ Soil Drainage
3 LIST	³ Light Required
IISSION LANTING	² Foilage
TREE COMMISSION	Plan Canopy Diameter
APPROVED TREE PLANTING LIST	Height/Spread
	DCPS ¹⁴
	Parks
	Right of Way
	Tree

FGEN

October 2018

Draw each tree symbol on the landscape plan to the diameter shown above to match the normal mature (20 year) canopy of each tree species. Do not overlap tree canopy can be used to each tree canopy circle of a sun loving crape myrtle overlapping the mature canopy circle of a live oak). However, tree canopy circles of the same species can overlap to create tree clusters or to create a solid, closely spaced row of trees. Also, new understory trees can be shown under existing shade trees if existing trees have high branching.

² Foilage: DECID = Deciduous, E'GRN = Evergreen

² Light Requirement: FS = Full Sun, PSH = Partial Shade (2-5 hrs. of sun or filtered sun), SH = Full Shade (<2 hrs. sun)

⁴ Soil Drainage. W-Always Wet (soil saturated for more than several days during growing season), OW=occasionally Wet (Soil saturated for several days during several days of growing season) WD=Well Drained

⁵ Drought Tolerance: HICH=High (no watering required once well established), MOD= Moderate (occasional watering required during dry periods in growing season), LOW= Low (frequent watering required during dry periods of growing season)

Growth Rate: SLOW=Slow (<1ft/ yr.), MOD=Moderate (1-2 ft/ yr.), FAST=Fast (>2ft/ yr.)

⁷ Use Live Oak cultivars (Q. v. 'SDLN' ("Cathedral" Live Oak) or Q. v. 'QVTIA ('Highrise' Live Oak) in medians when a single row of oaks with uniform spacing is desired. Use 'Highrise' Oak where oaks are near overhead power lines. Use common live oak for informal groupings

^{*} Limit use of River Birch, Red Maple, and Weeping Willow to clusters around retention ponds and in areas of R.O.W. undisturbed by construction. Do not use in medians or within 20 of pavement. These trees don't do well in alkaline conditions generally found near pavement. Because River Birch and Willows have a short life span, use these tree sparingly. Generally cluster with longer lived

⁹ Use Wax Myrtle only in mass planting for visual screening and transition into natural areas.

¹⁰ Provide 6'-8' minimum between Large Trees and pavement, curbs and other structures.

[&]quot;Trees not on the above approved list may be considered for approval by the Tree Commission. (www.coj.net/departments/public-works/tree-commission)

¹² Because of weeping nature of Drake Elm, limit use to medians 30' wide or greater, measured from the edge of travel lane (i.e. two 1.5' curb & gutter & 27' grassed median) and where the tree can be set back 15' from the travel lane, if planted on the side of the street

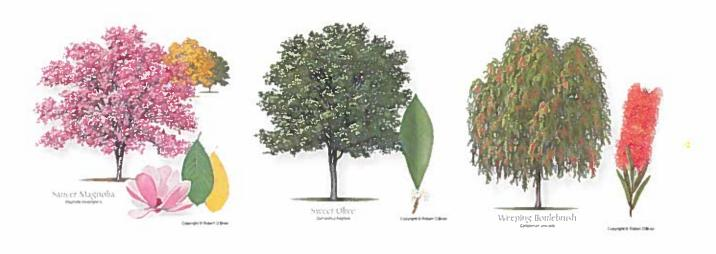
¹³ The definition of Florida-Friendly Landscaping 1th florida Statutes section 373.185 (adopted in 2009 in Senate Bill 2080) addresses "quality landscapes that conserve water, protect the environment, are adaptable to local conditions, and are drought tolerant. The principles of such landscaping include planting the right plant in the right place, efficient watering appropriate fertilization, mulching, attraction of wildlife, responsible management of yard pests, recycling yard waste, reduction of stormwater runoff, and waterfront protection. Additional components include practices such as landscape planning and design, soil analysis, the appropriate use of solid waste compost, minimizing the use of imgalion, and proper maintenance.

When landscaping on Public Educational Facilities in Florida (including colleges and universities), please refer to State Regulrements for Educational Facilities manual for a comprehensive description of planting standards at www.flrules.org 14 DCPS=Duval County Public Schools.

Proposed Trees

Small

Tree Sparkleberry



Large

Green Ash





The Florida House of Representatives

Office of the Speaker

MEMORANDUM

To:

Licensed Professionals

From:

Jose R. Oliva, Speaker

Florida House of Representatives

Date:

January 10, 2020

Re:

Private Property Rights, Chapter 2019-155, Laws of Florida

As you serve your clients, you may have encountered local government standing in your way or threatening sanctions or even levying fines for simply doing what you know, in your training and experience, to be the correct thing to do.

Those days are over.

Please take note of legislation passed in the 2019 session and signed into law by Governor Ron DeSantis. CS/HB 1159 prohibits a local government from requiring a notice, application, approval, permit, fee, or mitigation for the pruning, trimming, or removal of a tree on residential property when an arborist or landscape architect documents that the tree presents a danger to persons or property.

Recently, I reached out to local officials to urge them to review any local ordinances that may limit property owners' ability to remove or prune trees. I also advised them that continued enforcement of such regulations may constitute illegal restrictions.

If you are aware of specific cases of local government actions restricting the free exercise of property owners' rights as specified in CS/HB 1159, please contact our office. We will be happy to try to assist you in resolving any instance of illegal enforcement.

Thank you for your attention to this important issue.

Expenditures

Unencumbered Balance net of Reserves

Subfund 15F Available to Appropriate (Budget less Actual less Encumbrance less Unencumbered Budget balance)

INDEX CODE	Index Code Titles	BUDGET	Actual	Encumbrance	Unencumbered Budget Balance	Reserves	Unencumbered Balance net of Reserves
INDEX CODE	muex code ricles	DODGET	Actual	Liteumbrance	onencamberea badget balance	neserves	Neser ves
	Subfund 15F Revenue						
PWOD15FTP	TREE PROTECTION & RELATED EXPENSES	33,904,340	46,904,559		13,000,219		13,000,219
JXSF15FPW	TREE PROTECTION & RELATED EXPENDITURES	8,722,073	9,549,442		827,369		827,369
JXSF15F	TREE PROTECTION & RELATED EXPENDITURES	-	8,580		8,580		8,580
TRIN15FFR31R	TRF TO 15F TREE PROTECTION FR 31F	392	392		-		-
	CONVERSION AND NONCASH REVENUE ENTRIES		338,836		338,836		338,836
	Total Subfund 15F Revenue	42,626,806	56,801,810	-	14,175,003		14,175,003
	* Subfund 15F Expenditures						
PWOD15FFSAS	FORREST STREET ASH SITE TREE/PLANTING	587,850	581,856	5,995	-	-	-
PWOD15FNMS	NORTH MAIN STREET LANDSCAPING	62,057	52,901	F 404	9,156	-	9,156
PWOD15FBDAS	BROWN'S DUMP ASH SITE TREE/PLANTING	364,730	359,549	5,181	-	-	-
PWOD15FFCAS	5TH & CLEVELAND ASH SITE TREE/PLANTING	494,215	465,455	28,760	_	_	-
PWOD15FDCS	DUVAL COUNTY SCHOOL BOARD PROPERTY	125,000	32,757	-	92,244	_	92,244
PWOD15FZLAE	ZOO LANDSCAPING-ASIAN EXHIBIT	1,824,408	792,976	1,031,432		_	-
PWOD15FIBCL	INTERSEC,BRIDGE,MISC 09/10 LANDSCAPING	100,000	81,532	-	18,468	_	18,468
PWOD15FROW	COUNTY-WIDE TREE PROG-RIGHT OF WAY	6,979,980	4,943,915	454,536	1,581,529	-	1,581,529
	TREE MAINTENIANICE	2 520 442	2 272 722	110.000	45 525		45 525
PWML15F	TREE MAINTENANCE	2,539,113	2,373,722	119,866	45,525	-	45,525
PWOD15FATPP	AVONDALE TREE PLANTING PLAN	31,233	24,986	6,247	-	-	-
PWOD15FKSCP	KING ST. PLANTING COLLEGE TO PARK	85,366	69,260	16,106	-	_	-
PWOD15FHAMM	HAMMOND BLVD PROJECT	175,761	, -	-	175,761	_	175,761
PWOD15FVPP	COUNTY-WIDE TREE PROG-PRESERVATION PARKS	1,000,000	485,146	-	514,854	_	514,854
PWOD15FVAP	COUNTY-WIDE TREE PROG-ACTIVE PARKS	1,151,965	619,420	-	532,545	_	532,545
PWOD15FOSABP	OLD ST.AUG AT BARTRAM PARK	18,364	16,528	1,836	(0)	_	(0)
PWOD15FLAVC	LENOX AVE.PLANTING VERNA TO CASSAT	26,436	21,149	5,287	-	_	-
PWOD15FPRBB	PATTON RD AND BEACH BLVD TREE PLANTING	32,203	22,775	9,428	0		0
PWML15F630CT	630-CITY TREE PLANTING PROG	1,800,000	1,045,921	681,483	72,596		72,596
PWOD15FMANRD	MANDARIN ROAD TREE PLANTING	103,840	21,173	8,066	74,601		74,601
PWOD15FMRB	MONCRIEF RD BEAUTIFICATION PROJECT	409,341		409,341	-		-
PWOD15FSPRTR	SPRINGFIELD PRESERVATION TREE PLANTING	278,872	58,464	23,459	196,949		196,949
PWOD15FRAPR	RIVERSIDE AVONDALE PRES - RELEAF	781,748	366,316	415,432	-		-
PWOD15FLTTPP	LEVEL 2 TREE PLANTING PROGRAM	1,000,000	62,564	647,272	290,164		290,164
PWOD15FD8TP	DISTRICT 8 TREE PLANTING	263,837		263,837	-		-
PWOD15FTP	TREE PROTECTION & RELATED EXPENSES	3,548,513	2,097,444	-	1,451,069	1,434,654	16,415
JXSF15FPW	TREE PROTECTION & RELATED EXPENDITURES	2,000,635	-	-	2,000,635	2,000,635	-
JXSF15F	TREE PROTECTION & RELATED EXPENDITURES	265,741	-	-	265,741	265,741	0
	Subfund 15F Expenditures	26,051,208	14,595,806	4,133,564	7,321,837	3,701,030	3,620,807
	* Includes accounts with encumbrances and budget bala	inces					
	Unencumbered Budget Balance						
	Revenues						14,175,003

7,321,837

(3,620,807)

17,876,034

							Unencumbered Balance net of
INDEX CODE	Index Code Titles	BUDGET	Actual	Encumbrance	Unencumbered Budget Balance	Reserves	Reserves
	Subfund 15N Revenue	[
PWOD15NTM	TREE MITIGATION & RELATED EXPENSES	305,139	5,317,547	-	5,012,409		
	Total Subfund 15N Revenue	305,139	5,317,547	-	5,012,409	-	-
*	Total Subfund 15N Revenue	305,139	5,317,547	-	5,012,409		5,012,409
	*Subfund 15N Expenditures						
PWOD15NHR	HARTS ROAD TREE PLANTING	7,548	4,421	3,127	-	-	-
JXSF15N	TREE MITIGATION & RELATED EXPENSE	1	-	-	1	1	-
	MANDARIN ROAD TREE PLANTING	62,205	13,286	3,321	45,598		45,598
PWOD15FPRBB	PATTON RD AND BEACH BVLD TREE PLANTING	62,080	62,080	-	-	-	-
	Subfund 15N Expenditures	131,834	79,787	6,448	45,599	1	45,598
	Subfund 15N Available to Appropriate (Budget less A Better Jacksonville Plan		cumbered Budget balance)				5,012,410
PWCP351MIT	TREE MITIGATION PROJECT	1,717,826	-	-	1,717,826	<u>-</u>	1,717,826
	Better Jacksonville Plan (for Tree Mitigation) Availab	le to Appropriate (Budget less Act	ual less Encumbrance less Un	encumbered Budget balanc	e)	_	1,717,826
	Total 15F and 15N Funds						22,888,443
	Better Jacksonville Plan - TREE MITIGATION PROJECT						1,717,826
	Grand Total 01/20/2020						24,606,269
	Grand Total 12/13/19						24,492,916
	Difference						113,353